



# Scholars' Perspectives

#### Year 11

Amon Kimeli, Hirokazu Kurita, Indra Prasetyawan, Jaya A Roperez, Nilupa Samarakoon, Maxlimer Vallee, Dr Rochelle Wigley

### How we've got here?



## **Application and Selection Process**

**Selection Committee** 

Institutional support

By Dr. Rochelle
Wigley and
Dr. Dave Monahan

By Dr. Rochelle
Wigley and
Dr. Dave Monahan

SET QUALIFICATIONS **Final Selection** 

**Short list** 

**Interview** 

**Pre-selection** 

Accepted Applications



#### What have we got ourselves into?

#### **FALL Semester**

- Ocean Mapping I
- Geological Oceanography
- Application Tools for **Ocean Mapping**
- Math for Geodesy

**TRAINING** 

# 8 VISIT AB

#### **SPRING Semester**

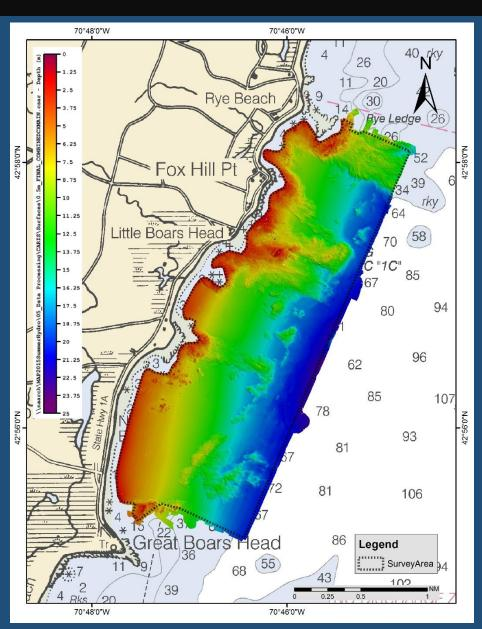
- **Ocean Mapping II**
- Geodesy and Positioning
- **Bathymetric Spatial Analysis**
- **Seamanship and Marine** Weather

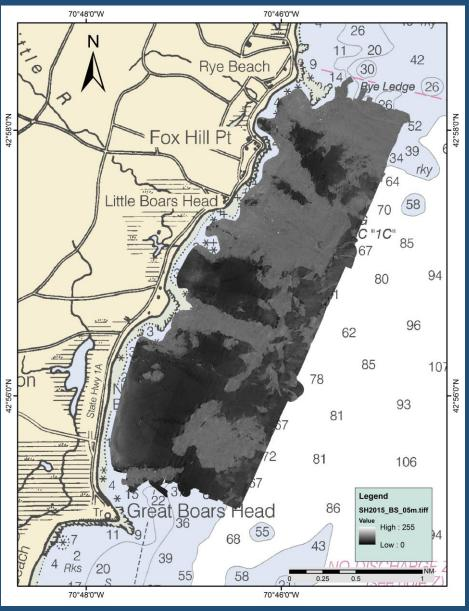
DEC | JAN | FEB | MAR | APR | MAY OCT

## **SUMMER HYDRO** (June –July)



### **SUMMER HYDRO** (June –July)






## GROUP LAB VISITS: NGDC Boulder, CO



#### GROUP LAB VISITS: NOAA HQ, Silver Spring, MD



#### Hydro

INTERNATIONAL

#### Article

#### First NOAA Chart Adequacy Workshop - 27/08/2015

Dr. Shachak Pe'eri, LT Anthony Klemm and Dr. Rochelle Wigley, USA



The key objective of the NOAA Chart
Adequacy Workshop was to demonstrate
techniques to evaluate the suitability of
nautical chart products using chart quality
information and publicly-available
information. The three-day workshop was
held in Silver Spring, Maryland, USA, from 14
to 16 July 2015. The attendees were
cartographers, hydrographers and potential
chart producers from hydrographic offices and
government agencies around the world. The

nations of the participants in the workshop included: Indonesia, Israel, Japan, Kenya, Malaysia, Philippines, South Korea, Sri Lanka, United Kingdom, United States and Venezuela.

The workshop began with a general overview of chart adequacy procedures, emphasising that the focus of the workshop was quality management (as opposed to uncertainty management where risk is calculated based on potential consequences by different users and vessels in different marine settings). NOAA's Lt Anthony Klemm stated the three main goals of the workshop: 1) Train an international group of hydrographers and cartographers; 2) Discuss and review a procedure for assessing chart adequacy based on the depth, main

http://www.hydro-international.com/content/article/first-noaa-chart-adequaey-workshop 4

Topmost: Cdr KaramuddinYusoff

Top: NOAA

## Internship/Lab Visit / Scientific Cruise

- Marine Chart Division NOAA
  - Satellite Image Derived Bathymetry (local data)
- · CCOM/JHC
  - Ocean Exploration and Research Okeanos Explorer
  - Bureau of Ocean Energy Management (BOEM) Project
- CARIS
- British Oceanographic Data Center
  - GMT
- R/V Langseth
  - ECS Survey
- R/V Maria S Merian

## What we got?



## When we're reminded to sit back...



#### どうもありがとうございました!!!



ඔයාට බොහෝම ස්තූතියි

**Maraming salamat po!!!** 

**Baie Dankie / Thank you!!!**