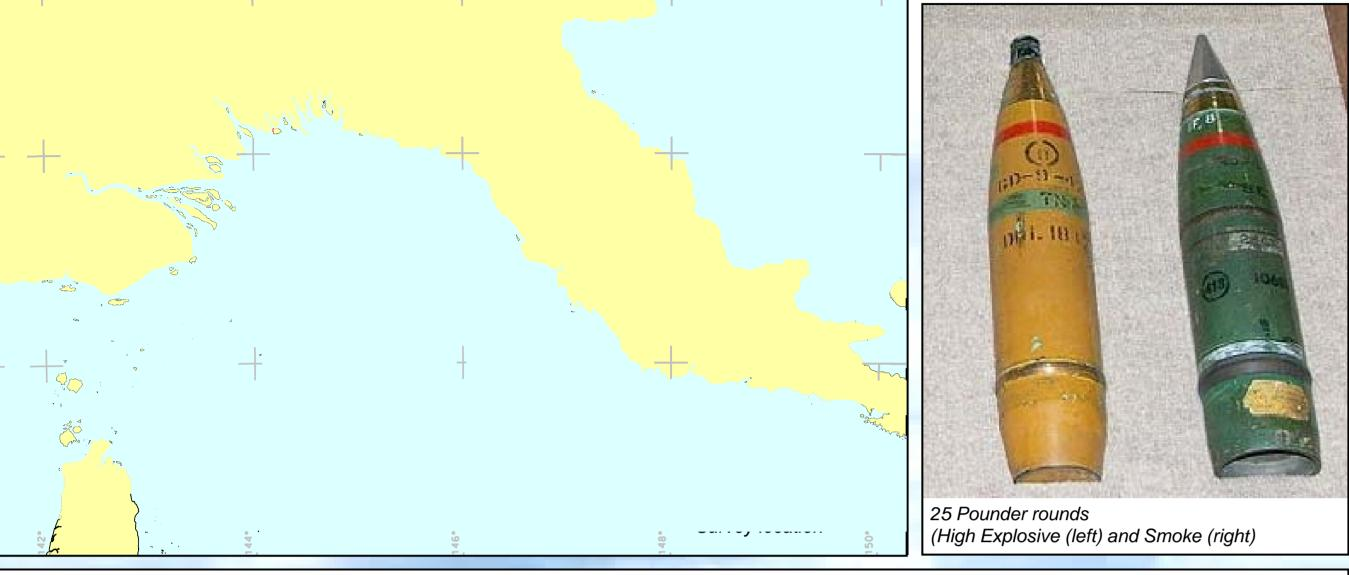


The PNG LNG Project proposes to develop gas fields in the Southern Highlands and Western Province of PNG and transport the gas via pipeline to an LNG facility in Caution Bay, near Port Moresby, for shipment to markets overseas. The processing facility site, and the last few kilometers of the proposed pipeline, are located in the vicinity of a World War II artillery testing range. The potential for unexploded ordnance (UXO) represents an ongoing hazard for the proposed development.



ugro Survey Pty Ltd were contracted by ESSO Highlands Ltd to provide marine survey services to locate any potential WWII-era UXO along the proposed pipeline routes and within the berthing and jetty areas in Caution Bay. The UXO are 25 Pounder Artillery shells, and measure 35cm long with a diameter of 9cm. Given the size and the sixty year age of the objects, they are impossible to detect with conventional magnetometers. In order to detect them, Fugro used a SeaQuest four-sensor magnetic gradiometer supplied by Marine Magnetics.

Scope of Survey

Caution Bay is fringed by mangrove trees, and has an intertidal reef platform extending approximately 1 km from the edge of the trees, with a water depth of 1 m to 2 m at the reef edge. The reef slopes steeply to a depth of 7 m approximately 50 m from the reef edge. From the base of this steep reef slope, the seabed is smooth silty sand which slopes gently to the west, reaching 17 m water depth at the end of the survey area 2 km from the reef edge.

The survey was conducted in two phases. The first, which covered water depths between the 17 m WD contour up to the reef edge (7 m WD contour) was carried out from the MV Blue Angel. For the areas above the reef edge, the water was too shallow for the *Blue Angel*, and a 3 m tender vessel was used to survey the remaining area up to the 0 m WD contour.

Gradiometer Theory

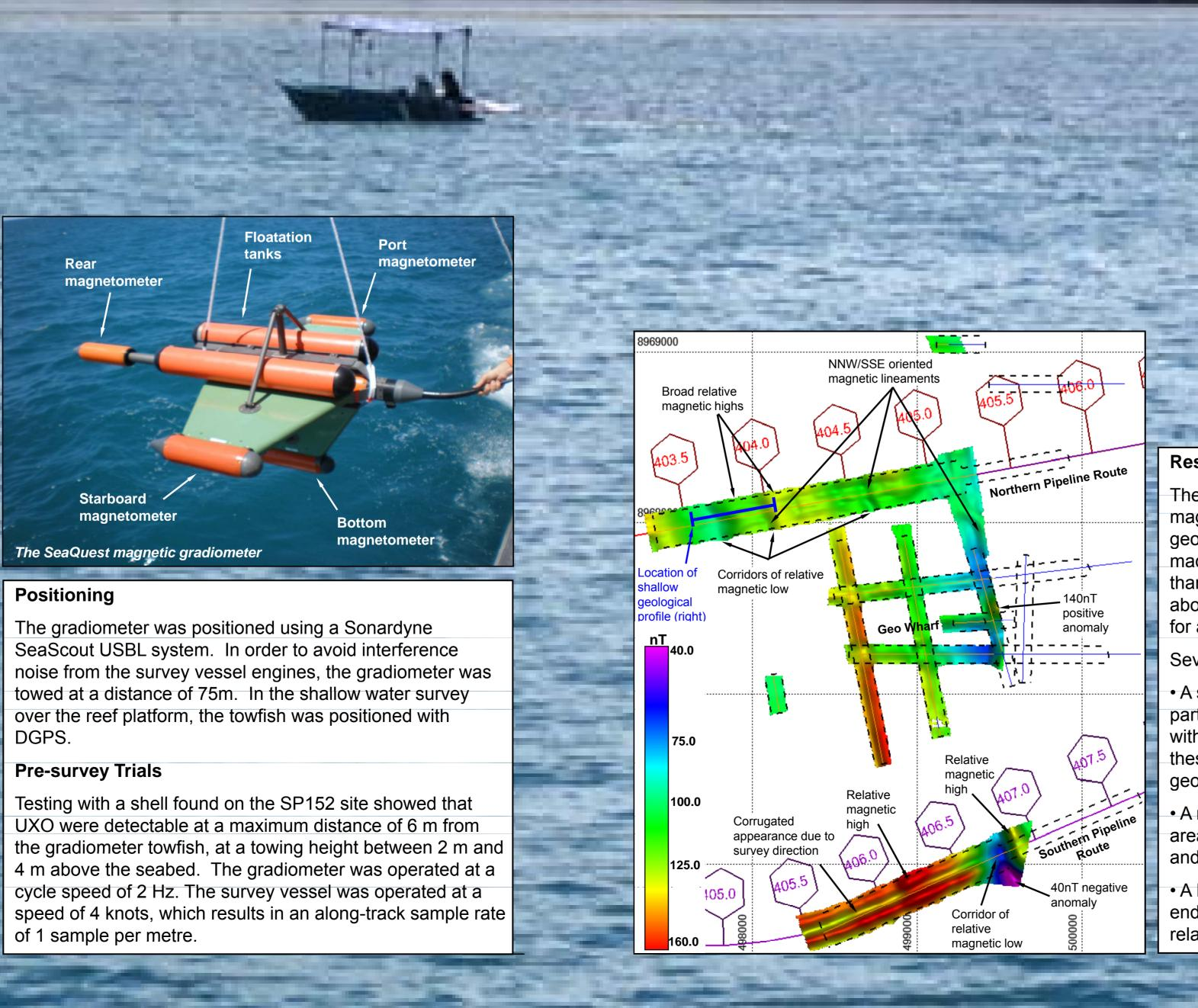
The SeaQuest magnetic gradiometer comprises an array of four magnetometers, which take total field readings at each sample location. The difference between the observed magnetic field value at each sensor can be use to calculate the magnetic field gradients in the X (horizontal), Y (longitudinal) and Z (vertical) directions. From these three gradients the Total Gradient can be derived according to the formula:

$$TG = /\Delta X^2 + \Delta Y^2 + \Delta Z^2$$

Where ΔX , ΔY and ΔZ are the horizontal, longitudinal and vertical gradients. Since the total gradient is a squared operation, the resulting anomalies are always positive. This removes the bi-polar effect of magnetic anomalies, and locates them directly over their source bodies, improving the accuracy of the survey.

	the second se
🛠 SeaLINK - [SeaLINK1]	
Be Command Chart View Bielp	. <i>0</i> ×
\$\$ \$\$ \$\$ \$\$ \$ \$ \$ \$ \$ \$ \$ \$ \$ \$ \$ \$ \$	
NOT REALLY MALE THAT THE REAL THE REAL THE REAL THE REAL	
Port (nT): 42692.89	L Grad -0.21
Portion Statesticity Top (nT) Rear (nT)	H Grad V Graft Grad:
When we want when we want when we want the second s	
Why why my Why Vinner warmen of	8
and and appending when were a	E Man Mar
When we what we we we	
he have any and a more of	man and a second and
my man man man man	التأفيف وبالمحاد الأحماد والأوجد لتأخذ متعاد والأت تتاوين
Bottom (m): -17.41	Total Grad (nTim): 1.92
Allaude (m) Costn (m) Real (deg) Ration (m) 20.00	Telar Grae (NTw):
	your man mark mark the man man man man man and
200	
n an anna an an an an an anna an anna an an	Points Read 7114 Start Points To Display 300
Doto Logging to Leyback Wwwith Signal Strength Depth Lebik We	
GPS Tagging Gradient OK Althude: Last Update: 045857.0	
Cursor Time Easting 0.0m Hardware 0.0m Lat 0.00.0000 W 061.095/0118152.5 T(042644.465.187.764.14) 1118.0444 S(14264.14).161.0444 F(042645.778.151.0444) D-0015.7.4002.076 061.095/0118152.5 T(042644.465.187.764.1451.118.0444) F(04264.154.118.0444) F(04264.137.118.0444) D-0015.7.4002.076 061.095/0118152.5 T(042644.815.045.0451.04441) E(04264.752.153.0464) E(042664.752.154.0444) D-0015.7.4002.076	p-02.9 r+02.0 %078.2 x+01311 y+07574 z-04582 X:489127.1 Y:8964267.2 Z:55L <interp-< td=""></interp-<>
H. J08/0418152.5 T (04244.965 167 0464 P)(04264,951 18 0464 S (04266.161 161 0464 R (04269.779 151 0464 D-0015.1 A002.07m 3.00/041815.3 T (042648.657 165 0465 P)(04264.5104 131 0465 S (04265.957 155 0465 R (04269.429 146 0464 D-0015.5 A002.05m 3.00/041815.5 T (04264.648 169 0465 P)(04264.5104 131 0465 S (04265.957 155 0465 R (04269.429 146 0464 D-0015.5 A002.05m 3.000/041815.5 T (04264.648 169 0465 P)(04264.649 129 0465 S (04266.021 55 0465 R (04269.418 176 D-0005.5 A002.05m 3.000/041815.5 T (04264.648 169 0465 P)(04264.649 129 0465 S (04266.021 55 0465 R (04269.418 176 D-0055.4 002.05m))	p=02; 9 r=02; 0 h078; 2 x=01111 y=07574 z=04582 X:469127; 1 Y:8643267; 2 2:551 <1NTERP> p=02; 9 r=02; 0 h078; 5 x=01311 y=07574 z=04582 X:469127; 1 Y:8643266, 2 2:551 <4ZLA> p=0.1 r=02; 0 h078; 5 x=0123; 0 +07575 z=04681 X:4691270; Y:8643266, 2 2:551 <4ZLA> p=0.1 r=02; 0 h078; 5 x=0123; 0 +07575 z=04681 X:4691270; Y:8643266, 2 2:551 <4ZLA>

Sample of gradiometer data showing a magnetic anomaly in total field (A), vertical gradient (B), and total gradient (C) data.



A Search for UXO in Papua New Guinea Mapping small magnetic anomalies under difficult conditions

Operational Difficulties

The survey encountered numerous difficulties, including trouble with the vessel, and operational difficulties with the gradiometer.

Strong currents and high winds made line-keeping difficult, and deployment and recovery of the gradiometer dangerous. Given the predominant trade winds in the region, the wind often exceeded 20 knots in the early afternoon, and operations were frequently suspended.

The seabed near the reef edge has numerous isolated coral and rock pinnacles and bomboras, which posed a risk to equipment

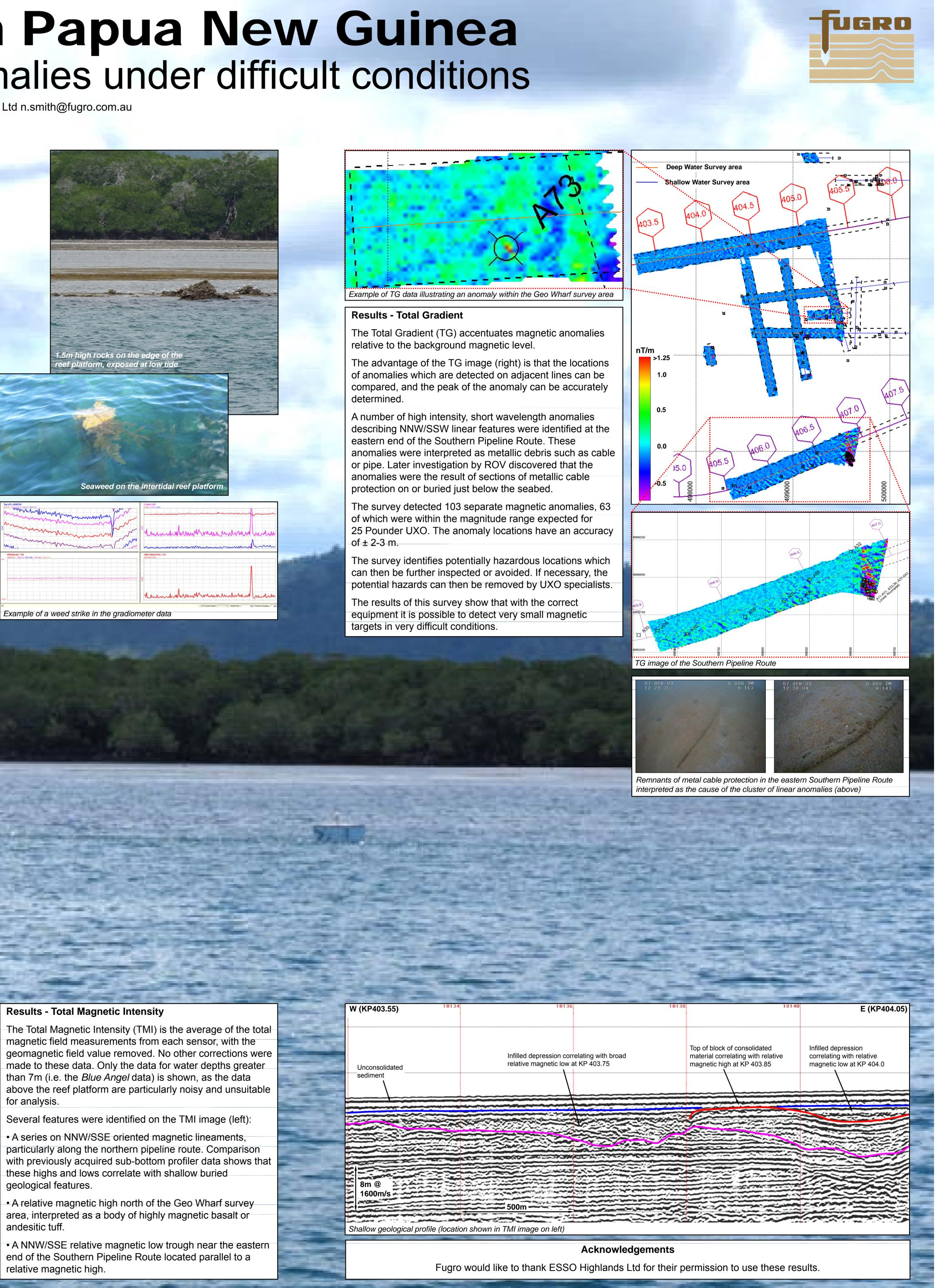
In places the reef platform was fringed with up to 1.5m high rocks. Survey operations were limited to daylight hours, and high tides.

The reef platform is covered in 2m high seaweeds. These seaweeds frequently tangled around the frame of the gradiometer causing "weed strike" artifacts in the data. These artifacts appear similar to intense short-wavelength magnetic anomalies, and care had to be taken to identify these false readings.

During the shallow water survey, a large foam block was affixed to the gradiometer in order to prevent it from impacting the reef platform and to keep the DGPS antenna above water. This had the additional effect of increasing noise in the data due to the increased movement of the gradiometer in small seas. Although magnetic anomalies could still be identified in these data, the shallow water data and deep water data are incompatible due to the relative background noise and intensity levels.

Despite these difficulties the survey was completed, and full coverage of the survey area was achieved. Given the limited range of the system a survey line spacing of 8m was required, meaning the total survey distance was approximately 250 line km.

N.Smith, Fugro Survey Pty Ltd n.smith@fugro.com.au



Results - Total Magnetic Intensity

The Total Magnetic Intensity (TMI) is the average of the total magnetic field measurements from each sensor, with the geomagnetic field value removed. No other corrections were made to these data. Only the data for water depths greater than 7m (i.e. the *Blue Angel* data) is shown, as the data above the reef platform are particularly noisy and unsuitable for analysis.

• A series on NNW/SSE oriented magnetic lineaments, particularly along the northern pipeline route. Comparison these highs and lows correlate with shallow buried geological features.

• A relative magnetic high north of the Geo Wharf survey area, interpreted as a body of highly magnetic basalt or andesitic tuff.

end of the Southern Pipeline Route located parallel to a relative magnetic high.

