Explore and Share Bathymetric Data with ArcGIS

Beata Van Esch, Tim Kearns October 2012 GEBCO Science Day






ArcGIS for Maritime: Bathymetry Business Problem


- Large volumes of data
- Unstructured metadata
- Unable to gain value from their data

ArcGIS for Maritime: Bathymetry

System for the management, discovery and <u>composite</u> modeling of bathymetric data & metadata.





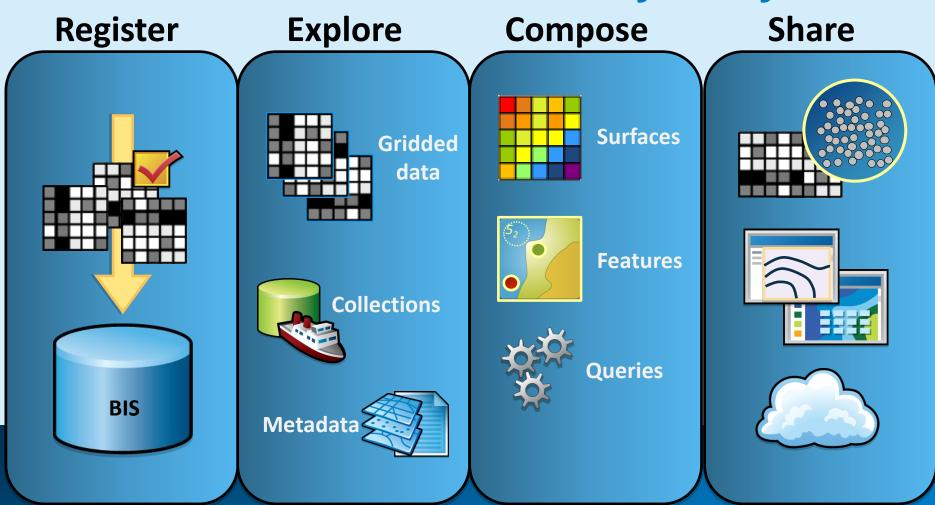


*Intelligent*Metadata

Optimized Storage

Interactive **Modeling**

ArcGIS for Maritime: Bathymetry



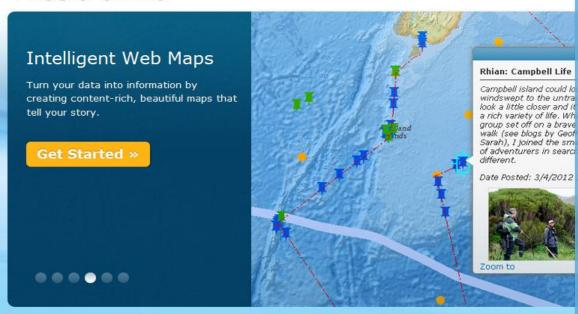


MY CONTENT

ArcGIS Online

GALLERY

ArcGIS



MAP

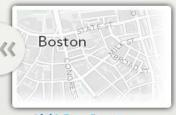
GROUPS

Access via Cloud

Find maps, applications and more... Q



Featured Maps





Make a Map »



Ocean Basemap



Geography, class, and fate: Passengers on the Titanic



Around





<HTML>



that can be

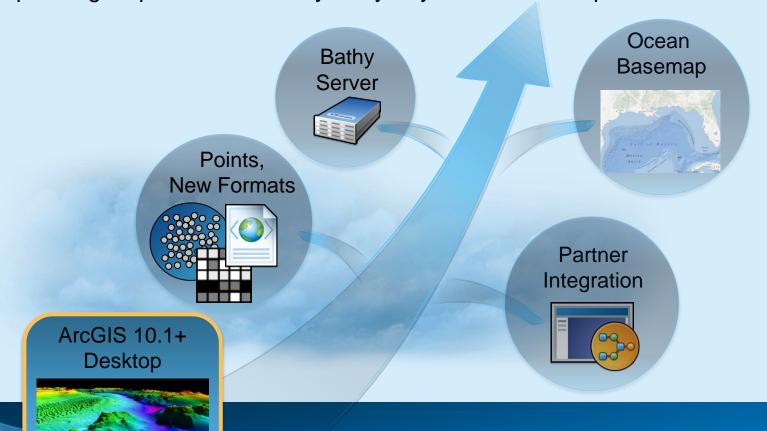
Create a map that can be viewed in a browser, desktop or mobile device. Share it on a blog, via email, or embed it in a website.

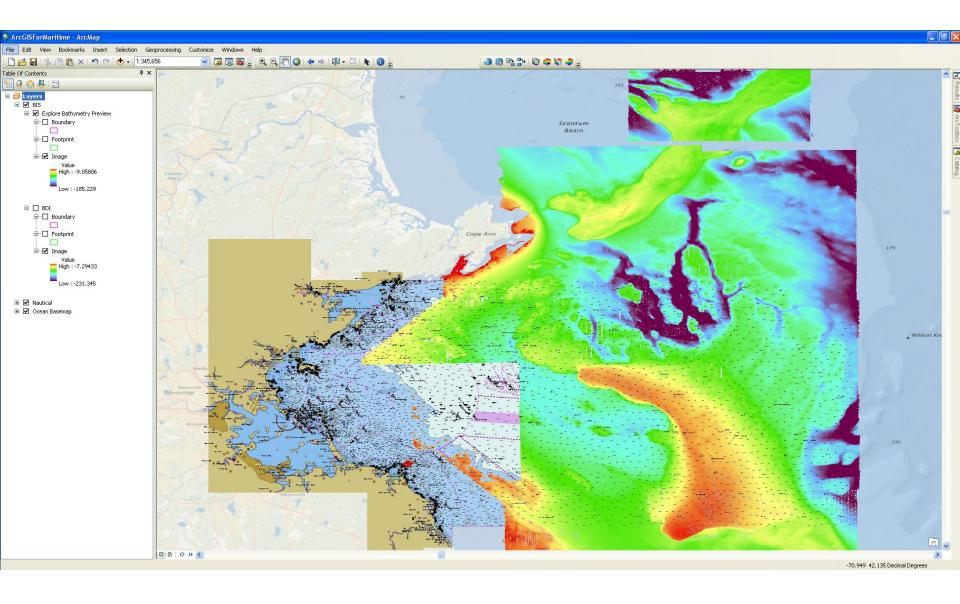
Create web apps without pro

Use ArcGIS Online web maps and easy templates to create a web apps within


Share

Product Roadmap
Expanding Capabilities of Bathymetry beyond the Desktop

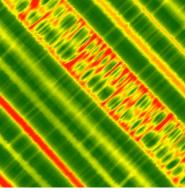




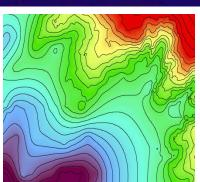




Metadata



Storage



Search

Modeling

Thank you.

