

Detecting Very Small Seamounts in AltiKa Repeat Cycle Data

K. M. Marks and W. H. F. Smith

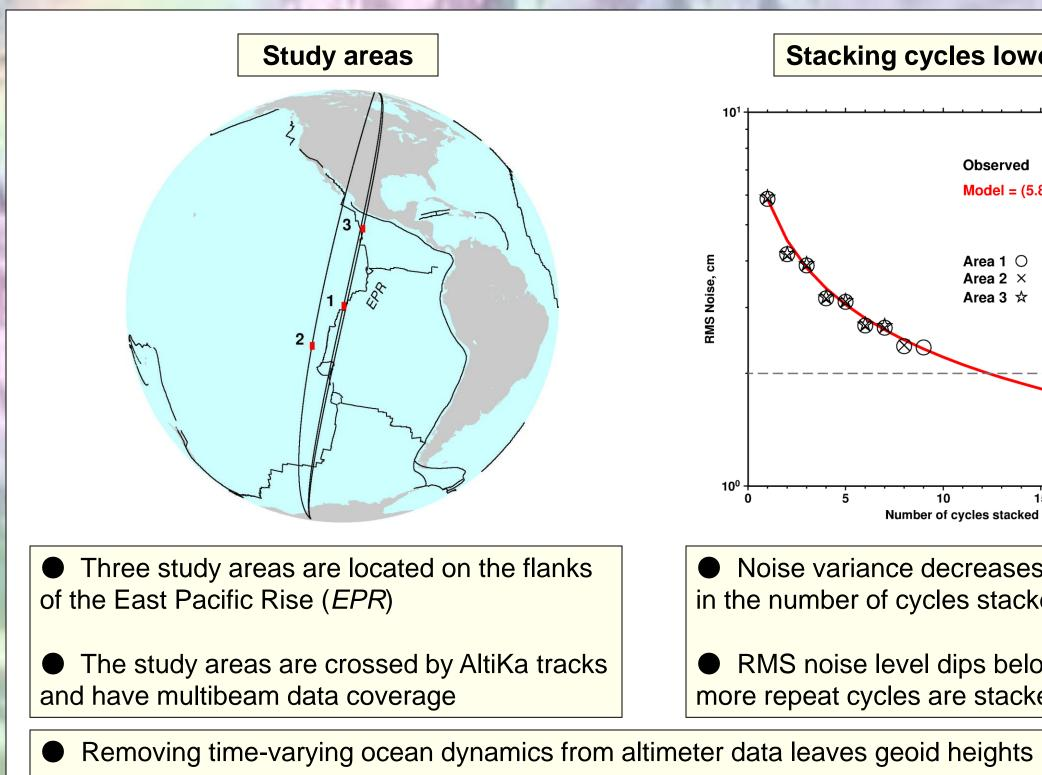
NOAA Laboratory for Satellite Altimetry, College Park, Maryland, USA

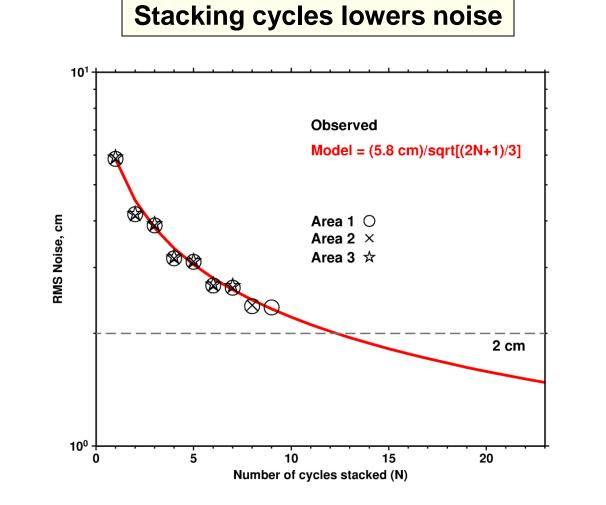


Abstract. There are hundreds of thousands of seamounts on the world's ocean floor. Even though small seamounts are much more common than large ones, it is the larger ones (taller than 2 km) that have been found in marine gravity fields derived from satellite altimetry. It is hard to find the smaller seamounts because the amplitude of their geoid anomaly decreases rapidly with seamount size.

A recent study by Smith (2015)* used single cycles of AltiKa 40 Hz sea surface height data to identify seamounts as small as 1.35 km tall. Our present study uses a method of "stacking" repeat cycles of 40 Hz AltiKa data profiles that improves the resolution of small seamount signals and lowers the noise. We find that noise variance decreases with an increase in the number of cycles stacked. The root-mean-square noise level dips below 2 cm when 12 or more repeat cycles are stacked (about 1 year of data). Seamounts smaller than ~1100 m tall are easily found in the stacked profiles, and seamounts as small as 500 m tall are perceptible. Coherence analyses between geoid height and topography shows that full wavelengths down to ~10 km are being resolved.

*Smith, Marine Geodesy, 2015, doi 10.1080/01490419.2015.1014950





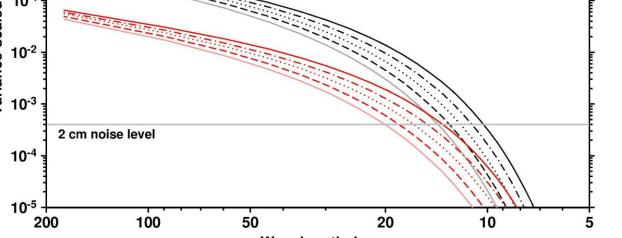
- Noise variance decreases with an increase in the number of cycles stacked
- RMS noise level dips below 2 cm when 12 or more repeat cycles are stacked (~1 yr of data)



Seamount size versus depth

080 m tall seamou

500 m tall seamoun

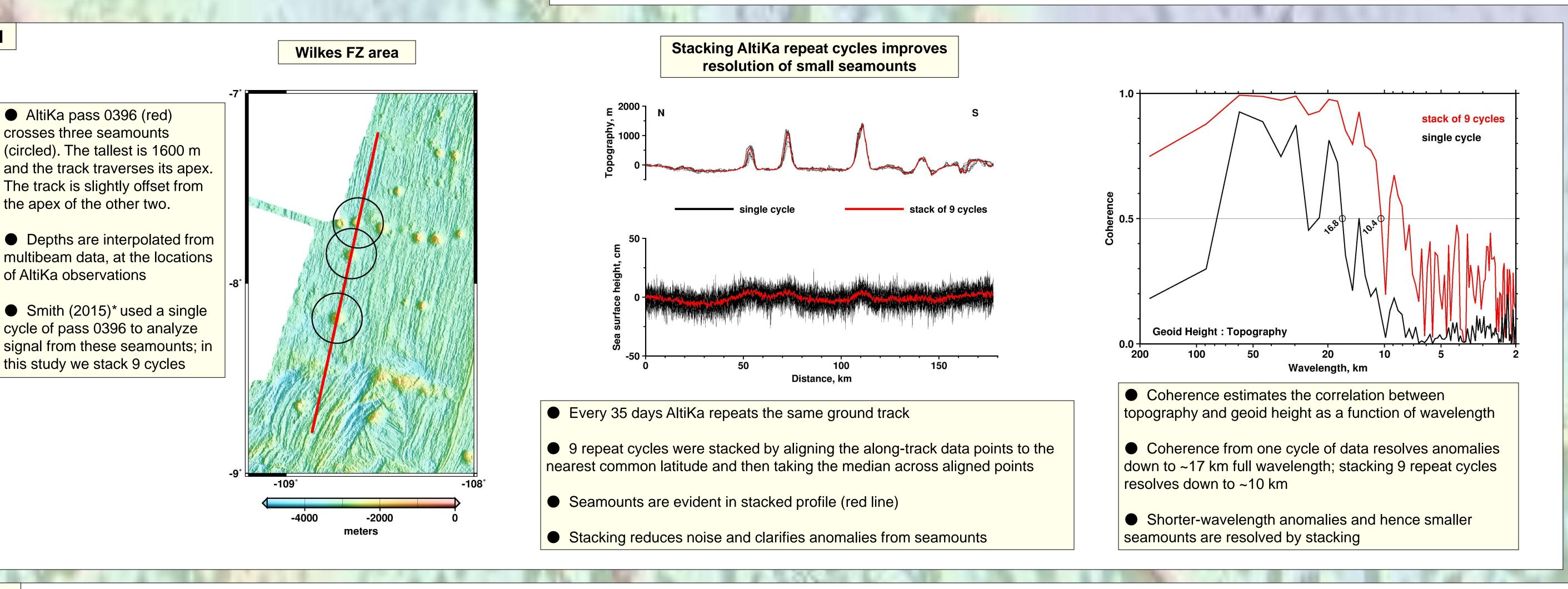


• What limits seamount detection more- depth of the seamount or small size? The answer is size.

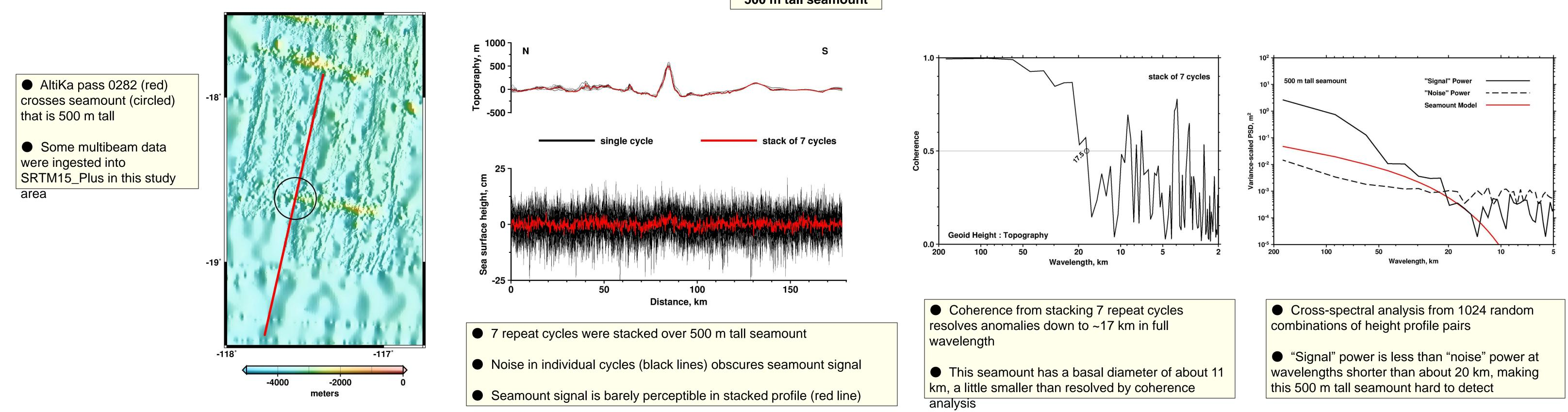
• The power from small seamounts (red lines) is lower than the power from large seamounts (black lines)

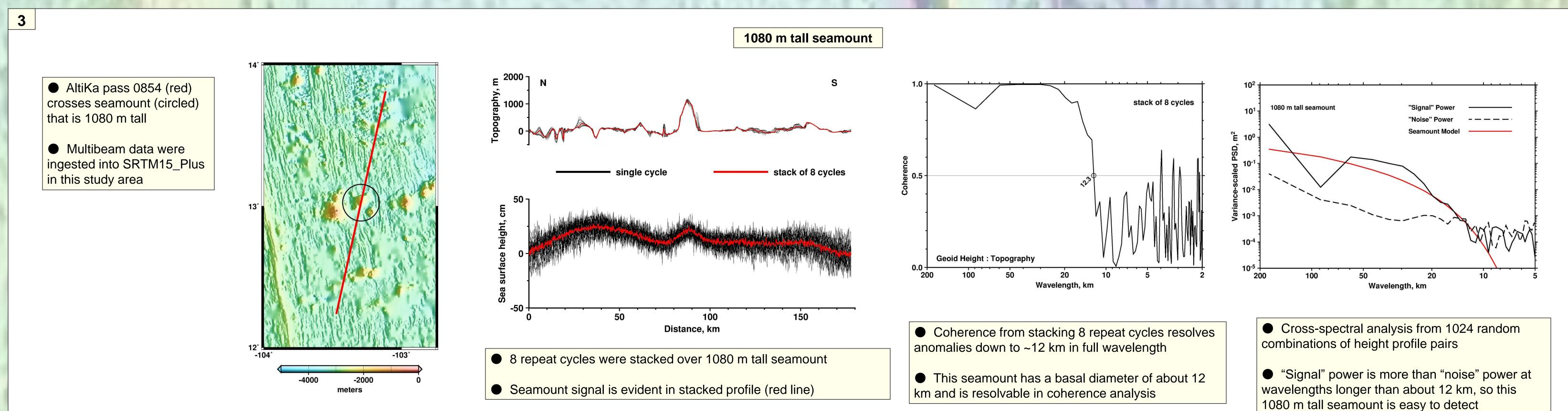
• A lower noise level will help reveal signal from smaller seamounts

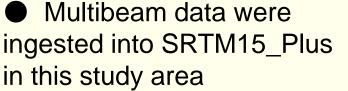
• Anomalies < 160 km in wavelength are associated with seafloor topography



500 m tall seamount







GEBCO 2015 Kuala Lumpur, Malaysia