

Lakebed 2030

Comprehensive Mapping of the Great Lakes

November 6,, 2019 Map the Gaps Symposium Linden Brinks Tim Kearns Great Lakes Observing System



244,160 sq. km 8 states 2 nations 1 province 30 million people Largest in world 22,684 cubic km

Fishery Recreation Agriculture Indigenous Peoples Commercial Shipping

Marine Protected Areas Public Works Universities Parks Canada TelCo CHS Research Survey State Parks NOAA Ports US Army Corps of Engineers Police Defense GSC Indigenous Peoples






Lakebed 2030 is going to fix all that.



Great Lakes Observing System Building a Technology Demonstrator

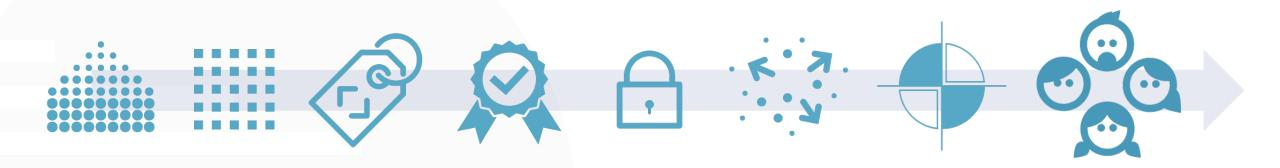


QUESTION

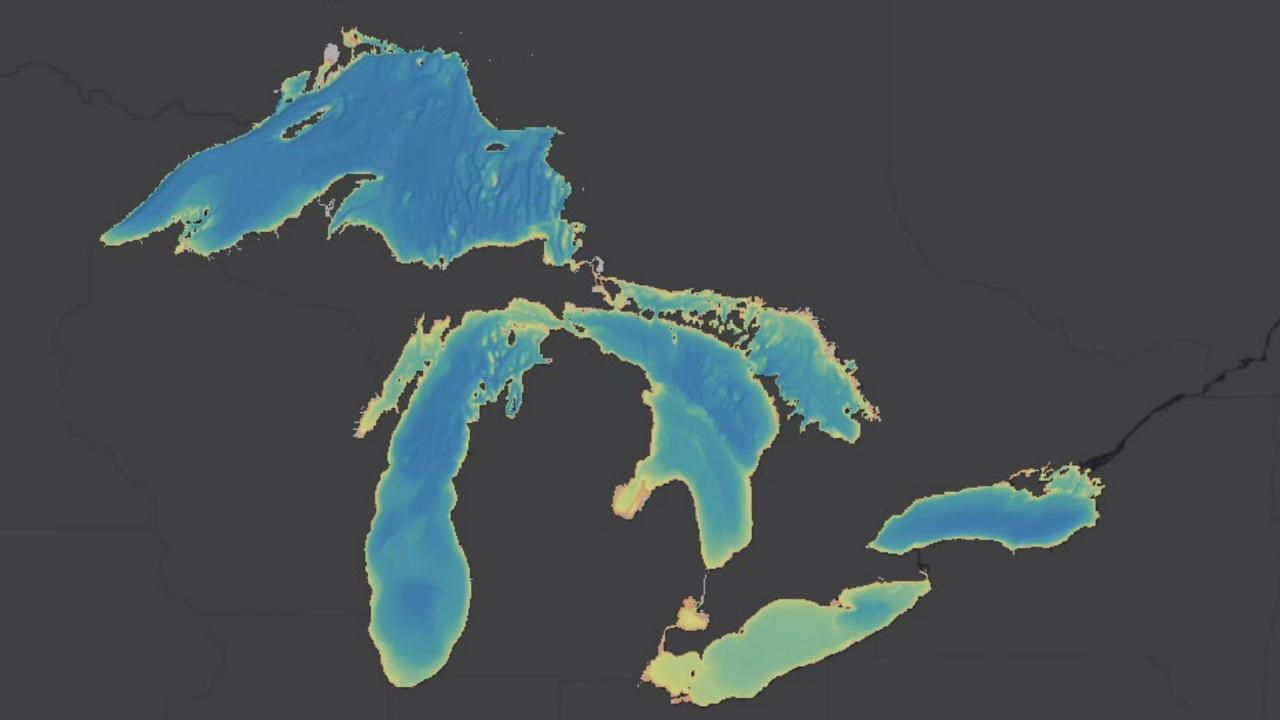
What? Where? Where not?

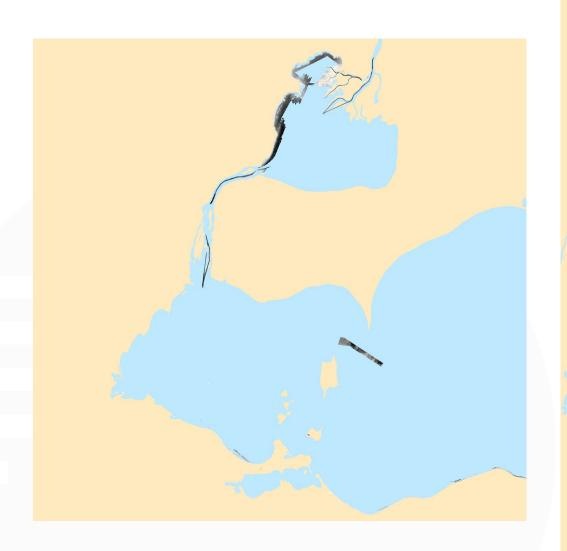


But it is not without challenges.



Data formats, standards, location, security and sources all vary widely across diverse groups.











Get involved! lakebed2030.org

Linden Brinks Data Coordinator linden@glos.us @realGLOS Tim Kearns Chief Information Officer tim@glos.us 206-495-2242 @jimmynotyres

