

Bureau of Meteorology bathymetry and forecasts

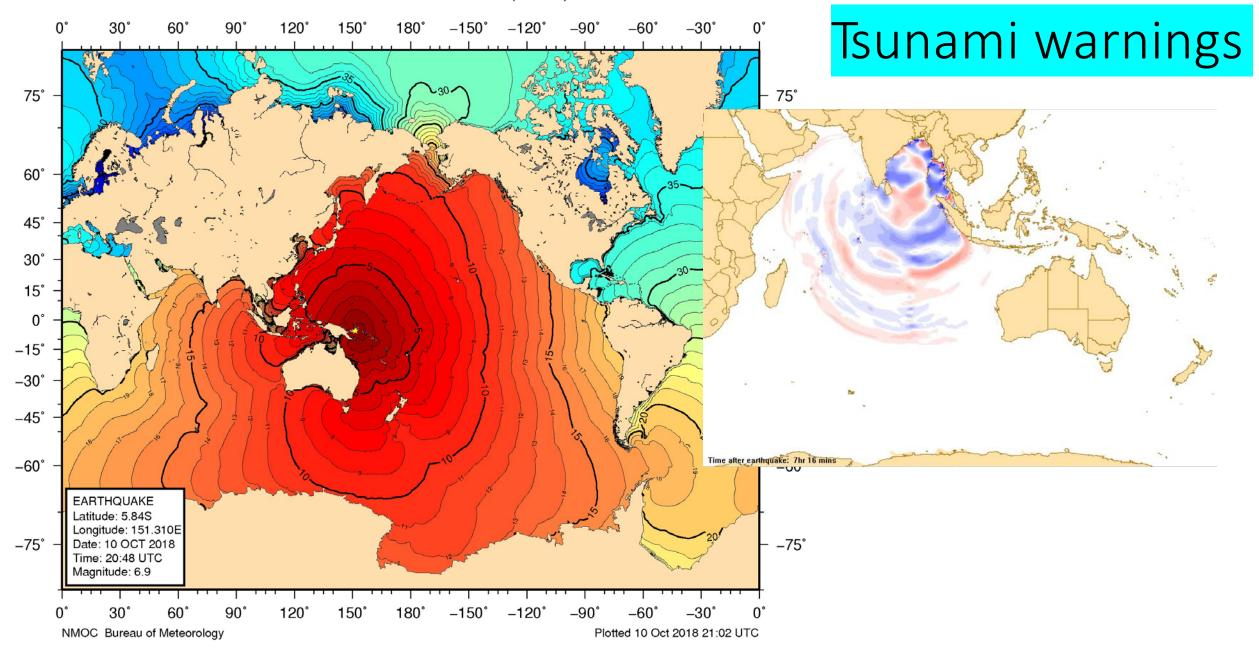
Nov 2018

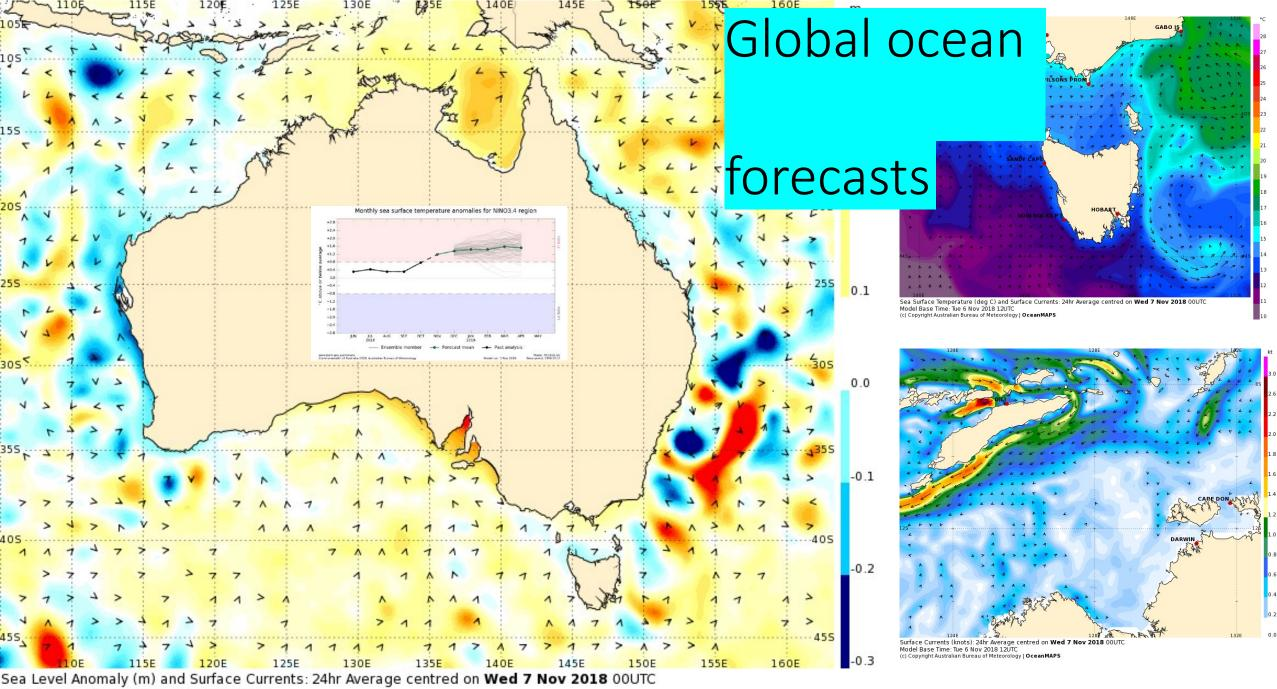
Andy Taylor Bureau of Meteorology

Operational ocean forecasts

- BoM does not produce bathymetry
- BoM does produce various ocean forecasts
- increasing coastal and shelf applications
- custom processing at model development phase
- managed on model-per-model basis

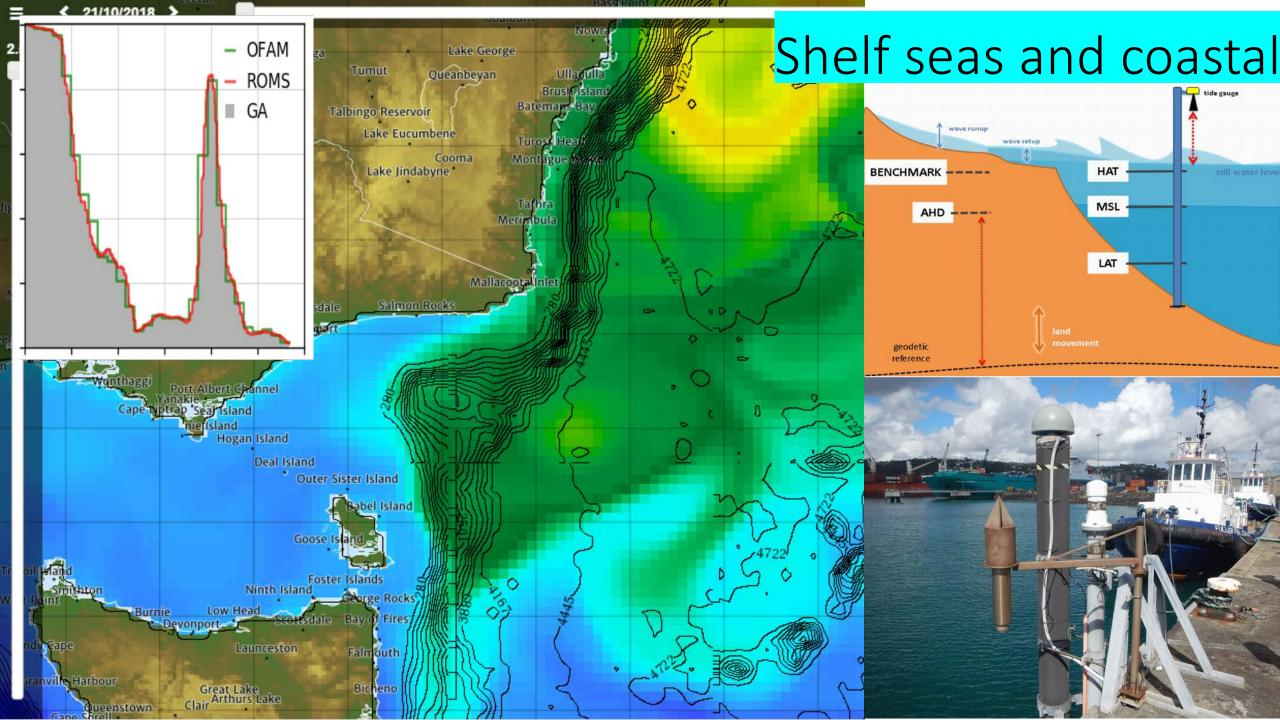
Estimated Tsunami Travel Time (Hours)

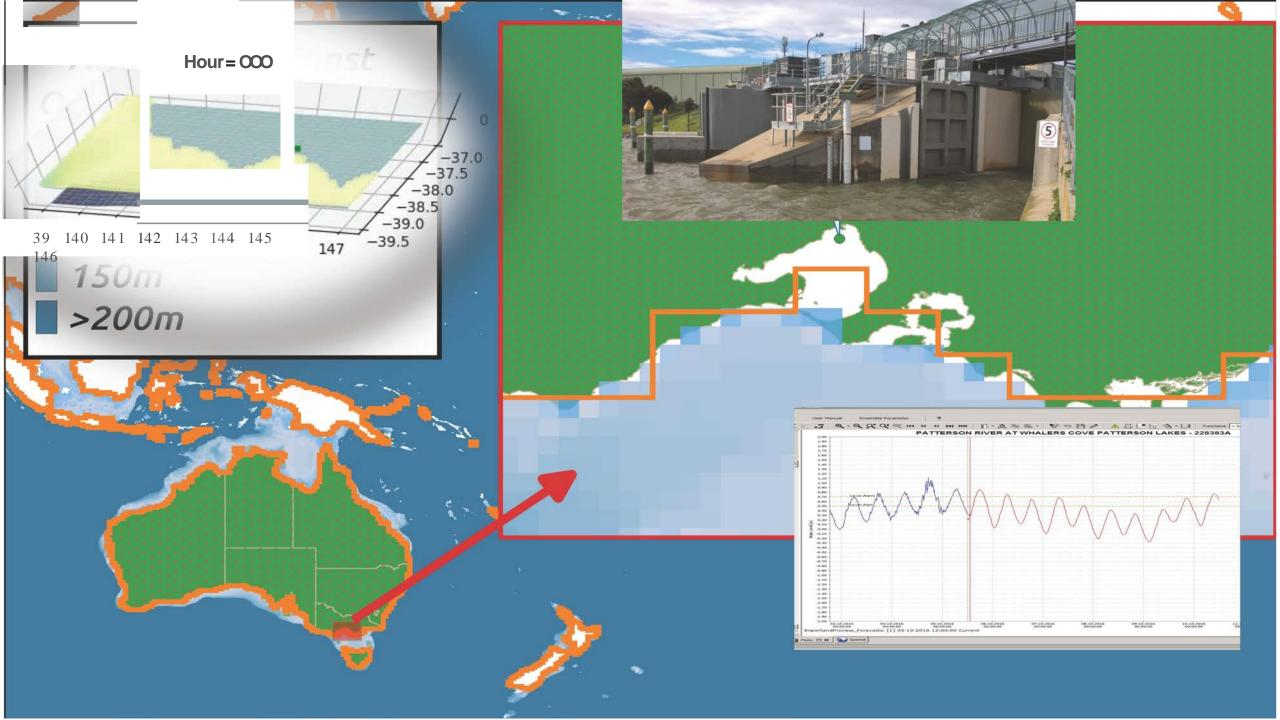




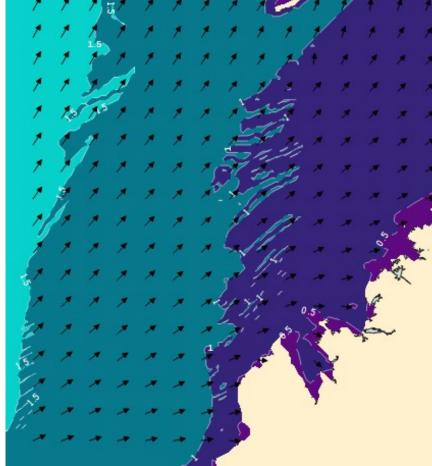
Model Base Time: Tue 6 Nov 2018 12UTC

(c) Copyright Australian Bureau of Meteorology | OceanMAPS



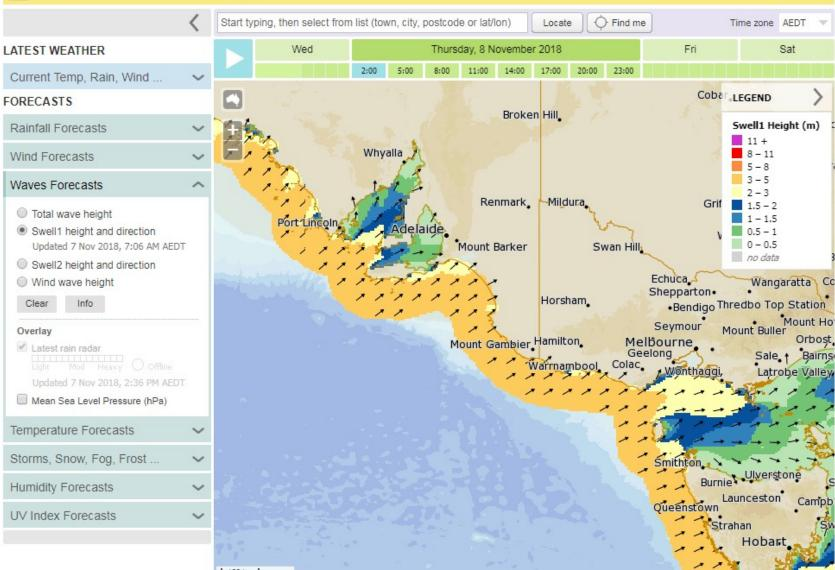


NWP Total Wave Height Valid: 13UTC Tue 06 Nov 2018



20 19 18 17

View the current warnings for Australia



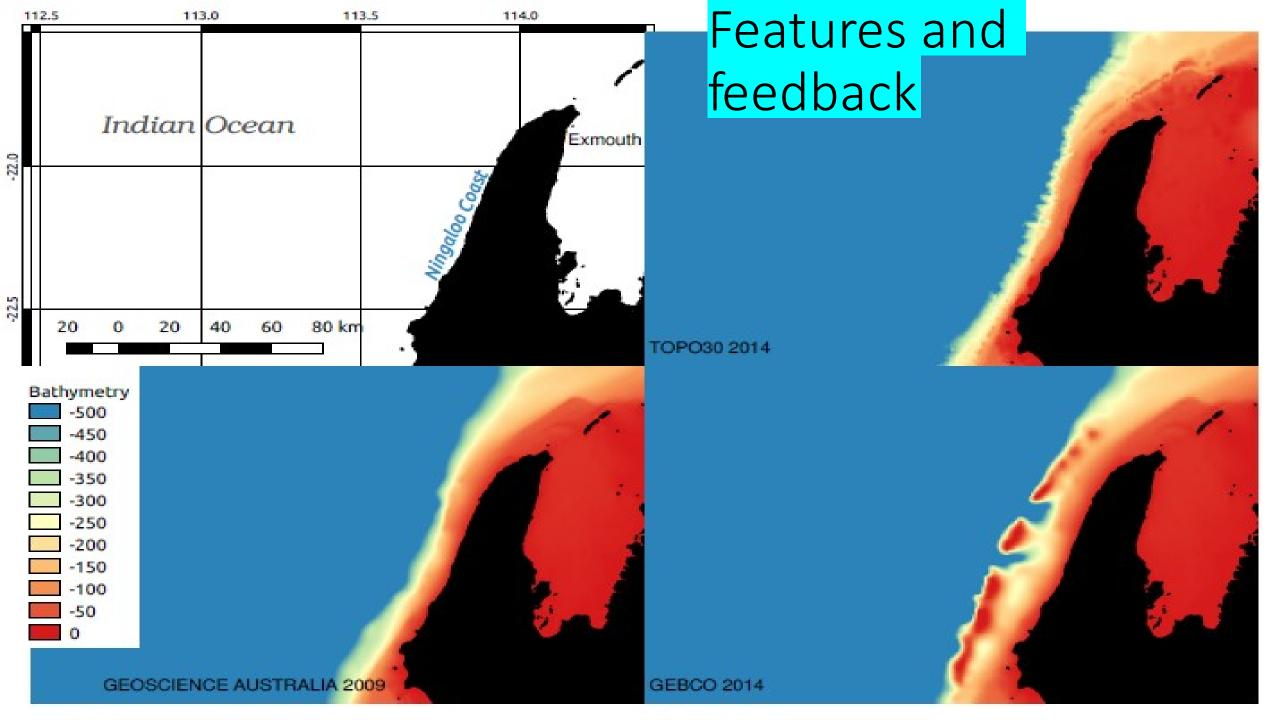
Marine waves

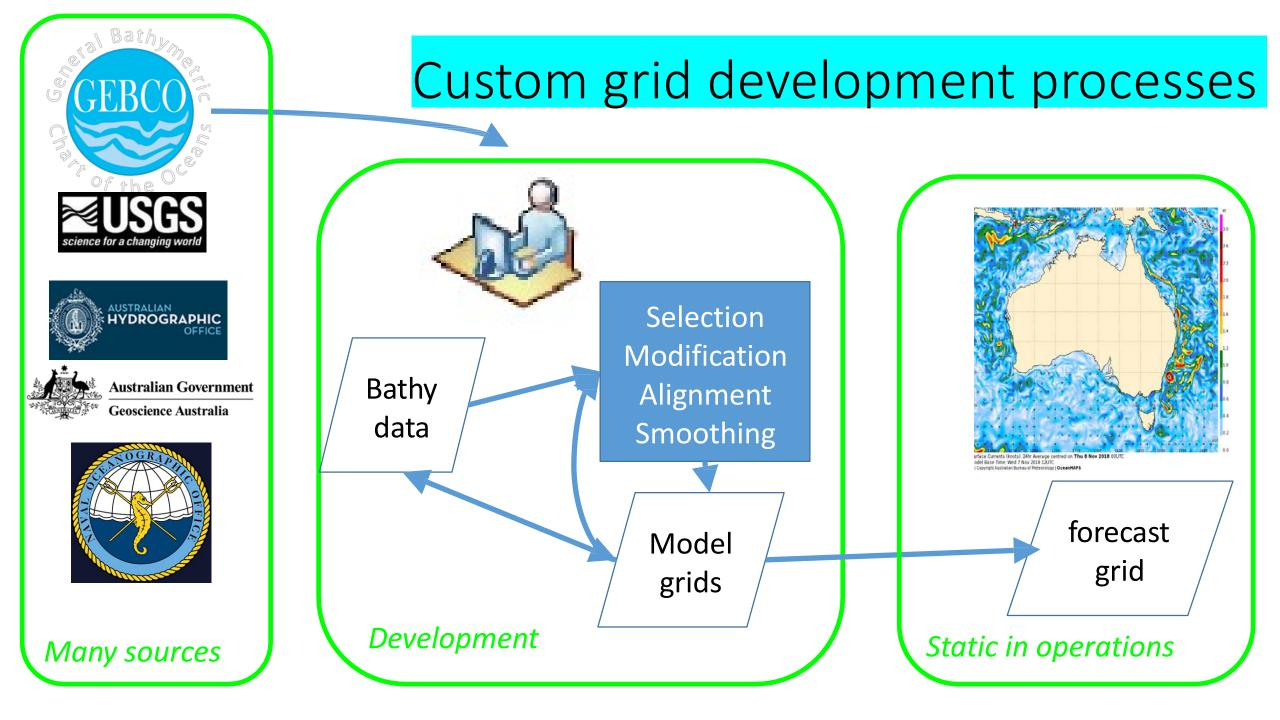
Sat

Mount Ho

Orbost,

Campb







http://www.bom.gov.au/

Andy Taylor Bureau of Meteorology