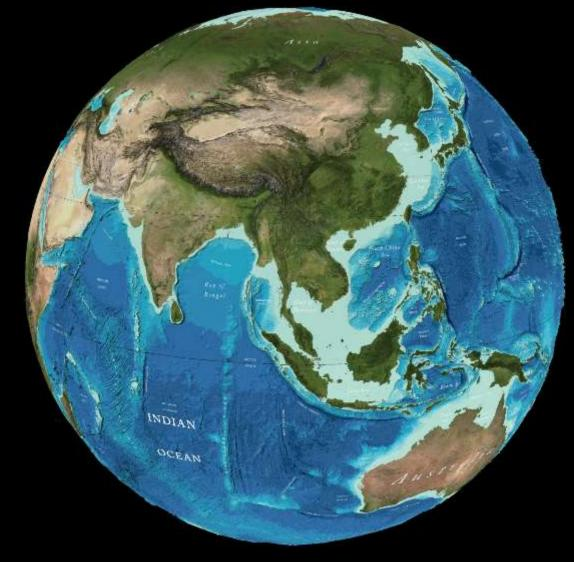


# TSCOM-SCRUM Kuala Lumpur 2015



## Kuala Lumpur Convention Center, Oct. 5, 2015

Paul Elmore, Convener; 15 Oral and 22 Poster Presentations; ~180 attendees

Thanks!!



# TSCOM-SCRUM Kuala Lumpur 2015



**GEBCO** overarching goal:

To produce the most authoritative coherent portrayal of the seafloor, from the coast to the deepest parts of the oceans

# How do our knowledge about the shape of the World oceans floor reach this level of detail?

Mars was mapped already in 1998 and 1999 by NASA's Mars Orbiter Laser Altimeter (MOLA). From Mars Express High-Resolution Stereo Camera (HRSC) images, DTMs of 50x50 m resolution are produced and ortho-images with 12.5 m resolution (*Gwinner, et al., EPSL, 2010*)

#### Tuesday Oct. 6 (SCRUM and TSCOM)

Tun Sri Lanang Room, Royal Chulan Hotel

GEBCO Contor of

#### 08:45-09:00 Arrival of delegates

09:00-0930 Welcome address by Radm Zaaim Hasan, Director General, National Hydrographic Center of Malaysia 09:30-09:35 Agenda (Jakobsson/Marks) 09:35-09:45 TSCOM Overview (Karen Marks ) 09:45-09:55 SCRUM Overview (Martin Jakobsson)

### Status Reports from regional bathymetric compilations and technical work on bathymetric grid

Status of GEBCO grid (Weatherall) EMODNet (Thierry Schmitt) Announcement of Crowd Source Bathymetry Meeting (Taylor) GEBCO Outreach update- Plan for webpages for students (Sung/Chang/Weatherall) GEBCO High-Resolution Product (Ferrini) GEBCO/Nippon Foundation Indian Ocean Bathymetric Compilation (IOBC) (Wigley) North Atlantic Seabed Mapping Project (Jencks/Wyatt) IBCAO/IBCSO/Baltic (Jakobsson) GEBCO Topic (Tani)

10.30-11:00 Refreshment Break
11:00 -12:00 Continue status reports
12:00-13:00 Plenary: Update the GEBCO grid (Marks/Jakobsson)
13.00-14:00 Lunch Break
14:00-15:30 Break-outs: 1) Update GEBCO Grid, 2) Outreach, 3)?
15:30-16:00 Refreshment Break
17:00 Adjourn
20:00-20:15: Arrival of guests for Welcome Dinner at Taming Sari 3, Ground Floor, Royale Chulan Hotel



#### Wednesday Oct. 7 (SCRUM and TSCOM)

Tun Sri Lanang Room, Royal Chulan Hotel

9:00-9:30 Summary of TSCOM/SCRUM Meeting 9:30-13:00 Crowd-Source Bathymetry Meeting (Taylor) 10:30-11:00 Refreshment Break 13:00-14:30 Lunch Break 14:30-17:00 Visit to PETRONAS Data Management Centre 17:00 Adjourn

## What is **TSCOM**?

## **Technical Sub-Committee on Ocean Mapping**



1.	Terms of Reference				
1.1	The Sub-Committee reports to the Joint IOC-IHO GEBCO Guiding Committee (GGC) as its designated authority for all technical matters relevant to the goals of GEBCO as set out in the Guiding Committee Terms of Reference and Rules of Procedure.				
1.2	The Sub-Committee shall:				
1.2.1	Maintain and improve GEBCO products and supporting data such as, but not limited to: a) A global bathymetric grid;				
designa	ted authority for all technical matters relevant to the goals of GEBCO as				
-	he Guiding Committee Terms of Reference and Rules of Procedure.				
1.2.2	recommend to the GC actions that will maintain the excellence of GEBCO products.				
1.2.3	Provide advice to individuals and appropriate authorities on the scientific and technical aspects of bathymetric mapping, as requested.				
1.2.4	Encourage and facilitate the location, acquisition and exchange of sounding, shoreline, remotely sensed and other data supporting bathymetric mapping.				
1.2.5	Investigate the application of GEBCO products, beyond the cartographic sciences, with the aim of producing products that are easily applied to other ocean sciences.				
1.2.6	Establish, nurture, and/or disband working groups, as needed, to carry out specific tasks or product developments that relate to the technical advance of the GEBCO Project.				
1.2.7	Work with SCUFN on matters of joint interest, such as, but not limited to, the shapes or outlines of named features and the automatic placement of feature names.				

## What is SCRUM? Sub-Committee on Regional Undersea Mapping

- The Sub-Committee shall:
- 1.2.1 Maintain liaison and cooperate with all existing regional mapping efforts chartered by the IOC under the International Bathymetric Chart (IBC) initiative as well as other relevant regional bathymetric mapping projects.
- 1.2.2. Act as an Editorial Board by reviewing and validating the resulting regional products before incorporation into the

#### CERCO alobal arid

# 1.2.1 Maintain liaison and cooperate with all existing regional mapping efforts

- 1.2.4 Encourage the establishment of new IHO/IOC regional bathymetric mapping projects to fill current gaps in global bathymetry.
- 1.2.5 Establish, support, and/or disband working groups, as needed, to carry out specific tasks or product developments that advance of the GEBCO Project.
- 1.2.6 Work with SCUFN on matters of joint interest, such as, but not limited to, facilitating the proposal of new undersea feature names within IBC areas, defining the geometry of named undersea features, and providing contacts with region specific expertise in bathymetry, geomorphology, and marine geology.



## **TSCOM 2015 (Chaired by Karen Marks)**

#### **Committee Members**

Jenifer Austin – Google Earth, USA Vicki Ferrini – LDEO, USA John Hall – Geological Survey of Israel Timothy Kearns – OneOcean Corporation, USA Karen Marks – NOAA, USA Marzia Rovere – Istituto di Scienze Marine, Consiglio Nazional delle Ricerche, Italy Thierry Schmitt – SHOM, France Walter Smith – NOAA, USA Shin Tani – Hydrographic and Oceanographic, Coast Guard, Japan Pauline Weatherall – British Oceanographic Data Center, UK

#### **Scientific Advisors**

Paul Elmore, NRL, USA Tony Pharoah, IHO, Monaco Martin Jakobsson, Stockholm University, Sweden David Sandwell, Scripps Institution of Oceanography, USA

#### There are many more active in TSCOM work

## SCRUM 2015 (Chaired by Martin Jakobsson)

#### Name

#### Organisation

Armando De Lisa Bornachera **Barry Eakins Benjamin Hell Boris Dorschel Choi Sung Ho Eric Moussat** Federica Foglini Fernando Oviedo Barrero Hans Öiås **Hugo Montoro** John Hall Li Sihai Martin Jakobsson **Mohammad Chowdhury** Paul Elmore Pauline Weatherall **Robert Anderson Rochelle Wigley** Serge Levesque Shin Tani Suzanna Carbotte

5	
CIOH	Colombia
NOAA/National Geophysical Data Center	USA
Swedish Maritime Administration	Sweden
AWI	Germany
Korea Hydrographic and Oceanographic Administration	Republic of Korea
IFREMER	France
Institute for Marine Sciences (ISMAR)	Italy
CIOH	Colombia
Swedish Maritime Administration	Sweden
Direccion de Hidrografía	Peru
Geological Survey of Israel (retired)	Israel
National Marine Data and Information Service	China
Stockholm University	Sweden
University of Chittagongù	Bangladesh
US Naval Research Laboratory	USA
British Oceanographic Data Centre	UK
Leidos Inc.	USA
University of New Hampshire	USA
Canadian Hydrographic Service	Canada
Hydrographic and Oceanographic, Coast Guard,	Japan
Lamont-Doherty Earth Observatory	USA



## **TSCOM Status – Fall 2015**




## GEBCO\_2014 grid released

## **GEBCO** Release paper published

Weatherall, P., K. M. Marks, M. Jakobsson, T. Schmitt, S. Tani, J. E. Arndt, M. Rovere, D. Chayes, V. Ferrini, and R. Wigley (2015), A new digital bathymetric model of the world's oceans, Earth and Space Science, 2, 331–345, doi:10.1002/2015EA000107.

## Cook Book contributions






September 2014

IHO Publication B-11 IOC Manuals and Guides, 63 At the 2009 GEBCO 25<sup>th</sup> Meeting of TSCOM, the "Cook Book Working Group" was formed to "create a manual that enables users to prepare and grid data for inclusion in GEBCO products," resulting in:

- IHO-IOC GEBCO Cook Book:
- IHO Publication B-11 (April, 2012)
- IOC Manuals and Guides, 63 (Oct. 2012)
- EOS "News Brief" announcing Cook Book was published in EOS Trans. AGU, Feb. 2013
- Article in Hydro Int'l (April, 2014) highlighted Cook Book
- Used as educational resource, including:
  - UNH CCOM/JHC Ocean Mapping classes
  - Texas A&M University
  - Workshops
  - Used internationally
- Available for Download: <a href="http://www.gebco.net">http://www.gebco.net</a>
- Citation format is published on GEBCO website
- Last update September 2014, seeking new materials



The IHO-IOC GEBCO Cook Book



September 2014

IHO Publication B-11 IOC Manuals and Guides, 63



## Status : Fall 2015 Regional Mapping Projects

IBCAO: 3.0 completed in GEBCO\_2014

IBCAO 3.0 printed map completed

3.1 is on the way.....

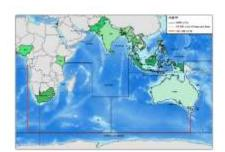
IBCSO Version 1.0 completed in GEBCO\_2014

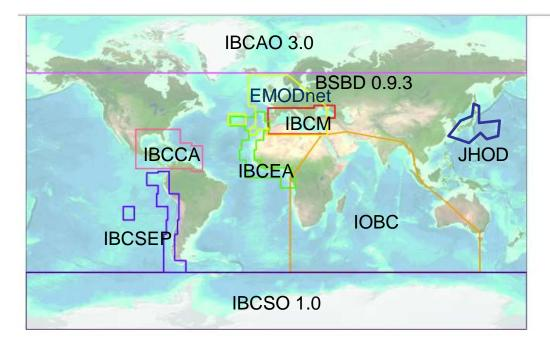
JHOD in GEBCO\_2014

BSBD 0.9.3 in GEBCO\_2014

EMODnet in GEBCO\_2014

IOBC Work ongoing<





#### Intergovernmental Oceanographic Commission (IOC) Regional Mapping Projects

GEBCO has long benefitted from contributions from the work of the IOC Regional Mapping Projects. Find out more about the individual projects from their web sites (where available) hosted at the US National Geophysical Data Center:

- International Bathymetric Chart of the Arctic Ocean (IBCAO)
- International Bathymetric Chart of the Southern Ocean (IBCSO)
- International Bathymetric Chart of the Caribbean Sea & Gulf of Mexico (IBCCA)
- International Bathymetric Chart of the Central Eastern Atlantic (IBCEA)
- International Bathymetric Chart of the Mediterranean (IBCM)
- International Bathymetric Chart of the South Eastern Pacific (IBCSEP)
- International Bathymetric Chart of the Western Indian Ocean (IBCWIO)
- International Bathymetric Chart of the Western Pacific (IBCWP)

#### -70° N 30° N 10° N 10° S -30° S -50° S -70° S 60° E 120° E 150° E 120° W 90° W 60° W 30° W 30° E 90° E 150° W 180° 180\* IBCAO V3 Olex AS data Multibeam bathymetry BCSO V1 Single beam bathymetry EMODNet 2013 Bathymetric contours from charts Baltic Sea Bathymetry Database Geoscience Australia Grid 2009 Trackline control information from SRTM30\_plus base grid Japan Coast Guard grid

## 19% is comprised of grids provided by regional compilations



## 2014



## **New SCRUM/TSCOM initiatives and engagements**

- North Atlantic?
- IBCAO-Greenland
- IBCAO-Svalbard
- ARDEM (New Western Arctic and North Pacific Digital Elevation Model)
- swIOBC (Southwest IOBC)
- Arctic-Antarctic seafloor mapping meeting in Monaco 2016
- Crowd source bathymetry



## **Some Highlights**

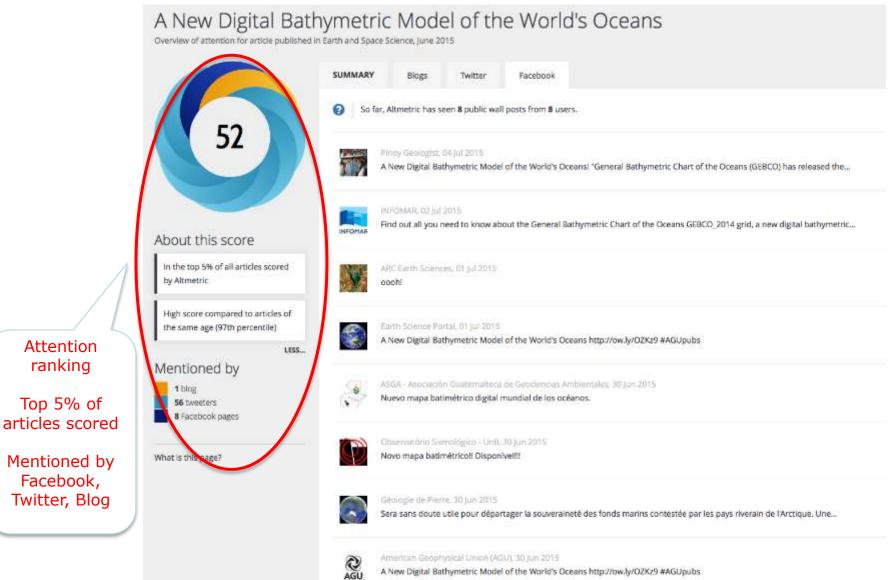
## **Release Paper Metrics**

Attention

ranking

Top 5% of

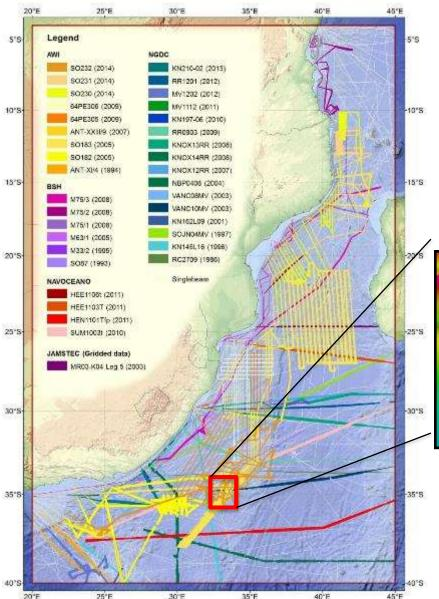
Mentioned by Facebook, Twitter, Blog



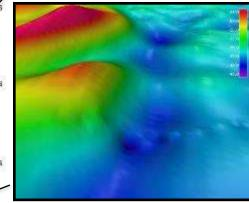
A New Digital Bathymetric Model of the World's Oceans http://ow.ly/O2K29 #AGUpubs

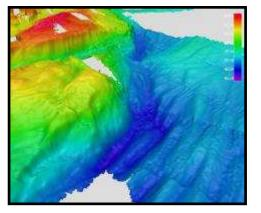
## swIOBC using IBCSO gridding





- Database: About 21% high resolution data and 79% GEBCO
- Data from 10 different institutes
- swIOBC is derived at AWI by Laura Jensen, with support by Jan Erik Arndt
- V1.0 is expected to be published in 2016 ► will become part of the IOBC






Existing GEBCO data, ~ 1000 m Resolution

Jan Erik Arndt, AWI

Bathymetry data of SO232 (2014), ~ 250 m resolution as the swIOBC will provide.



A regional bathymetric map of the Eastern Mediterranean area was previously published in 1994, compiled from all the depth measurements available at the time. In recent years a large amount of new gridded bathymetric data was collected offshore Israel within the framework of research and hydrocarbon exploration activities.

The continuing interest in the Israeli EEZ (Exclusive Economic Zone) by oil and gas companies, academia and governmental agencies requires an up-to-date high resolution bathymetric grid of the EEZ. In this work we present a detailed bathymetric grid of the largeli EEZ that was compiled from all available data sets.

Data Set a Used to Greate the	w Map (was details in Images B & C)		
<ul> <li>Multibeam bathymetry acquired by IOLR between 2001-2010</li> <li>3D Selsmic Surveys</li> </ul>	<ul> <li>GSI-MGD seismic survey of Ras al Bayada during "Operation Litani" in 1978</li> </ul>		
Southern Israel     Emed 2009 2010 Merge     Sara Myra     Arie     Pelagic     Neta Royee     Ruth C     2D Seismic Surveys     Horizon 1983	Lebanese coastal and fishing charts     Northweetern Area     Medimap Group Meditemanean multibeam sonar compilation available to contributing members as a 500m grid.     Eastern Area		
o Isramco 1988	GSI-IOLR-SOI Israel NBS EM1002		

2013.

topographic dataset.

O 181 amco 198 o Isramco 1991

- o Petro Med
- o. Spectrum 2001
- o TGS 2000
- o TGS 2008
- Legacy data sets
- o Northern Area
- French Ifremer's "Shalimar" EM302. survey by R/V Suroit in 2004 for the\* Lebanese government.

Infrastructures in 1999. GSI-MGD reconneissance selamic surveys 1971-80. The land data is from NASA METI ASTER2 30m GDEM global

multibeam sonar survey 2001-

Oceana coastal pipeline survey

done for the Ministry of National

In the shallow area (10 to 1600 m below MSL) mapping is primarily based on multibeam. In the deeper part of the EEZ mapping is based on 2D and 3D selamic surfaces and well control. The 3D selamic sets used in this work consist. of seven adjacent and overlapping seismic cubes (Fig. A). In areas with no multibeam or 3D seismic coverage, data from 2D seismic profiles was used (Fig. B). The depth to the sea-floor in the seismic data is correlated to the 'peak' of the first seismic reflection across the 3D cube or 2D profile. When the seismic data was available only in two-way travel time it was converted to depth using speed of sound in the water column (1520 m/s).

Working Steps

- 1. Manual picking of WB seismic reflector on 3D data (Fig. C)
- 2. Auto-picking of entire 3D cube (Fig. D)
- 3. Surface creation (spatial resolution as seismic data)
- 4. Depth conversion (where needed)
- 5. Surface adjustment to WB from well control (Fig. E)
- 6. Merge 3D surfaces (Fig. F)
- 7. Manual picking of WB seismic reflector on 2D lines.
- 6. Create surface of 2D picking
- 9 Depth Conversion of surface
- 10.Merge 3D & 2D water bottom surfaces
- 11.Merge seismic water bottom surface with legacy & land data (Fig. G,H)

#### A New Bathymetric Map of the Israeli EEZ: Preliminary Results

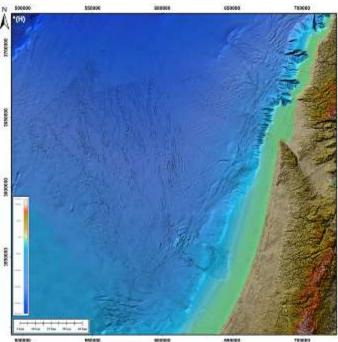


Hall J.K. (1), Lippman S. (2), Gardosh M. (2), Tibor G. (3), Sade A.R. (3), Sade H. (3), Golan A. (3) Amit G. (3), Gur-Arie L. (4), Nissim I. (2)

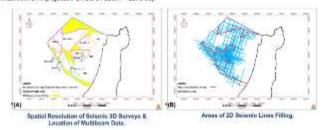
1.Geological Survey of Israel, 30 Malkhe Israel, Jerusalem 96501, Israel

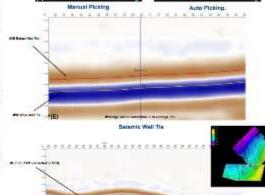
2.Ministry of Energy and Water Resources Administration, 216 Jaffa, Jerusalem, 94383, Israel Israel Oceanographic & Limnological Research Ltd., Tel-Shikmona, P.O.Box 8030, Haifa 31080, Israel


4. Survey of Israei, 1 Lincoln, Tel-Aviv 14171, Israei



"1:120.000, UTM projection (WGS-64 datum - Zone 36).







Research in the Advantage Seismio Surface & MB Data Merging.

The new bathymetric surface is compiled from various data sets with different spatial resolutions (A). As a result there are areas with clear and distinct features while other areas show faded and non-continuous features. We plan to update the present surface with new multibeam surveys that will be conducted by the R/V Bat Galim which will be operational in 2015. A high resolution version of the bathymetric grid will be used by government agencies whereas a lower resolution version will be available to the general public.



#### The New Israeli Research Vessel for the Exclusive Economic Zone

Gideon Tibor - Israel Oceanographic & Limnological Reasearch, Haifa, Israel



#### 1. Abstract

The extensive exploration and production activities in the Israeli Exclusive Economic Zone (EE2) in recent years, the need to monitor it and to collect systematic environmental and marine data have lead the Israeli Government to purchase a new research vessel for the deep water. In June 2014 the Bot Golim, a Klein Klasse German support vessel, was purchased from the Israeli Navy who owned it since 2006. The refitting of the Bot Golim into a modern research vessel with capabilities to map, sample and analyze the seafloor, sub-bottom and water column from WD of 10-3,000 m was based on the guidelines set in the Science Mission Requirements (SMR) for Regional Class oceanographic vessels. The R/V Bot Golim will serve the needs of the different governmental agencies and academia for marine data and will be fitted to combat oil spills and assist in search and rescue missions

#### 2. 8ackground

In 1932 David Ben-Gurion, the primary founder and first Prime Minister of Israel, said that "Both seas of Israel -The Mediterranean Sea and the Red Sea are the prolongation of Israel's economy and contain enormous hidden possibilities". Sixty eight years later this vision came true as large-scale natural gas deposits have been discovery within the EEZ of Israel (Fig. 1). The 1st offshore discovery was. Nos gas field in 1999 than exploration activity increased drastically after the discovery of the giant Tamar and Levisthan fields in 2009-2010. The Levisthan gas field (~18 Tcf) is one of the world's larger offshore gas finds of the past decade.

d on the Mission I Class onim will nimmental and will r search Figure 1 inrue FEE

#### R/V Bot Galim missions & capabilities The R/V Bot Galim will be a general-purpose research vessel serving the needs of the different

poverimental agencies and academia. It will have the capabilities to map, sample and analyze the seafloor, sub-bottom and water column from WD of 10-3,000 m. The R/V Bot Gallm will also be fitted to combat oil spils, operate ROV and other autonomous vessels that will also assist in search and rescue missions.

#### 4. The Klein Klasse Vessel

The Bat Golim, a Klein Klasse support vessel, was built in 1990 by Larssen Shipyards in Germany. General features:							
admente Je	State Mater	Max. 8145 24	6414- 1.2m	Discourse of the Case of the O	11.000 nm 1.000 nm (Pg 3)		
Max Professor	Million GJE Leen	Max-specifi Lines	1274mm	Argulan	20200 MP (cm) &		
Fact Decisi	118W			Preparation	490 KW Januto (regard)		

Figure 4: Wet/Dry Labs

5. Acoustic testing

The acoustic testing was conducted by Gates Acoustic

Services. The Bat Galim appears to be a relatively

quiet platform for a future multibeam sonar

installation. Propeller cavitation characteristics are

good and no machinery noise was noted that will

impact future sonar data. It is predicted that in the

absence of bubbles, the acoustic levels expected

during normal ship operations will be similar to other

vessels equipped with mid-depth multi beam sonar

systems (Fig. 3). These expected levels should not

cause acoustic degradations to sonar operations.

Anoratic level of faller gooding location. The is line to the US Ravy in sentist vessel annual application at each i these bequetoes. But that tapically some live are 15 to 20 dill quints that applicate some live are 15 to 20 dill quints that anorationstanai hy draphone data.

Figure 5: Telescopic A Fram


contact info: Dr. Sideon Roor (



The refitting of the flat Galim into a modern research vessel follows most of the guidelines set in the

6. Refitting to modern R/V

Science: Massion Requirements (SMR) for Regional Class oceanographic vessels that were developed as part of the Academic renewal efforts by the University-National Oceanographic Laboratory System (UNOLS). The Dot Gollm will be equipped with a L3 OP level 0 system; 36 m2 of Dry 8. Wet labs built in 20-25' removable containers (1 e.4); 4 ton, 4 m width and 5-7m high telescopic A-Frame (Fer 5).



The acoustic equipment will be installed in a 3.5 m x 2.6 m gendera (fig. 6), th will include: Kongsberg EM-302 (1X2 deg.) and EM-2040 multibeem systems; Knudsen Chirp 3260 sub-bottom profiler and 12 kHz single beam echo sounder; Teledyne RDI Ocean Surveyor 75 kHz ADCP; UnkQuest TCSSODha USBL Teledyne Reson 5Hz-120KHz hydrophones and Valeport mini sound velocity sensor. Other sampling and mapping equipment will include: GED Marine Survey Systems high resolution seismic imaging with Geo-Spark 2000X and multichannel streamer; SBE 12 Carousel water sampler with CTD, box and 9 m piston cores (built similar to USGS desgrd.

- Acquired by Israeli Government for marine data collection
- R/V Bat Galim to conduct multibeam surveys of EEZ

John Hall, Geological Survey of Israel (ret.)

## Fram 2014/15 Ice Drift



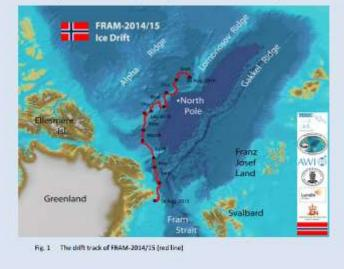
Ice drift station FRAM-2014/15 summary

Why ice drift stations?

An ice drift station is a logistic alternative to:

- I) explore areas of the Arctic Ocean not accessible to loebreakers,
- carry out scientific field experiments which cover the full annual cycle and requires physical presence.

FRAM-2014/15 was an ice drift station using a medium sized hovercraft as logistic and scientific plotform operated by a crew of two persons. The hovercraft was equipped as a scaled down modern research vessel. Work space for geologic and oceanographic work was set up on the ice separately. The station was deployed on first year ice from toebreaker Palarsterm on 30 Aug. 2014 in the Makarov Basin, upstream of the target, the Lomonosov Ridge (Fig. 1). The drift during the next 12 months covered over 1.900 km with scientific data acquisition and includes an unprecedented five complete crossings of Lomonosov Ridge. The drift during November through April were in a part of the Arctic Ocean not accessed by diesel driven icebreakers unless assisted by a nuclear icebreaking vessel. The expedition was recovered by the sesting vessel Havsel at 81° N on 18 Aug. 2015.



## FRAM-2014/15 drift of R/H Sabvabaa in the Arctic Ocean is completed

- Successful mission
- Scientific data were collected:
- Bathymetry
- Seismic reflection
- Current profiles
- Ocean temperature
- Weather
- Atmospheric data



John Hall, Lee Freitag

## **Nautical Chart Adequacy Workshop**

- Workshop developed and hosted by NOAA Coast Survey and UNH/CCOM
- Trained hydrographers on procedures to assess adequacy of nautical charts using public information
- Used Chapter
   "LANDSAT 8- Satellite-Derived Bathymetry" of Cook Book



Workshop- July 2015

Shachak Pe'eri and Rochelle Wigley, UNH/CCOM

 Included visit to NOAA Laboratory for Satellite Altimetry