

POLAR SCIENCE FOR PLANET EARTH

Overview of bathymetric data collected by the British Antarctic Survey

Alex Tate
Geoscience Data Manager

Seafloor mapping platforms

- RRS James Clark Ross Polar Science
 Kongsberg EM120 (1°x1°) multibeam
- RRS Ernest Shackleton Antarctic Logistics
 Kongsberg EA600 singlebeam
- RRS James Cook Worldwide science
 Kongsberg EM120 (1°x1°)
 plus EM710 multibeam



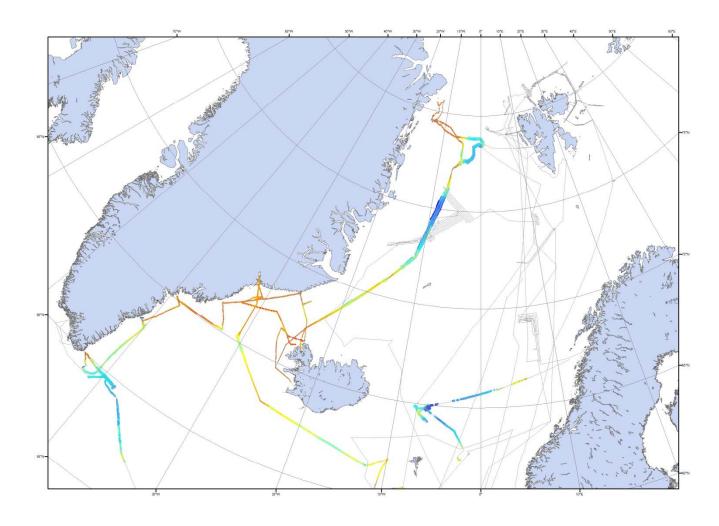








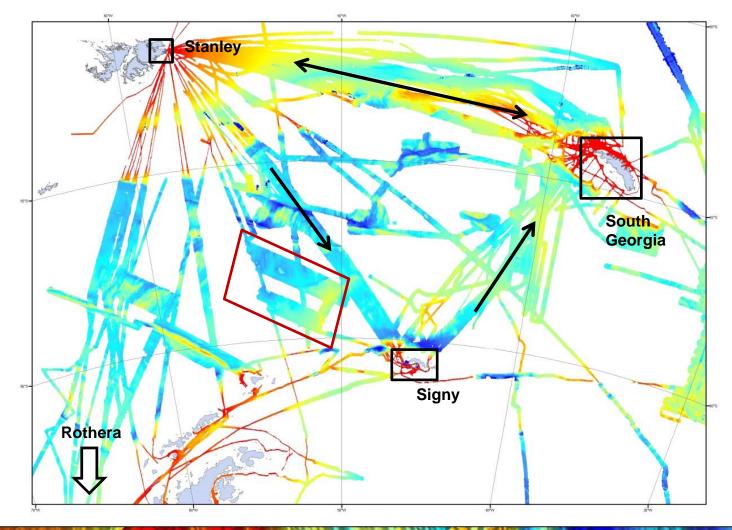
Operational Areas








Scotia Sea in detail







Long Term Monitoring and Survey - recent multibeam data (2008-10)



Links with other mapping efforts

- UK Hydrographic Office
- International Bathymetric Chart of the Southern Ocean
- Lamont Doherty (GeoMapApp)
- British Oceanographic Data Centre





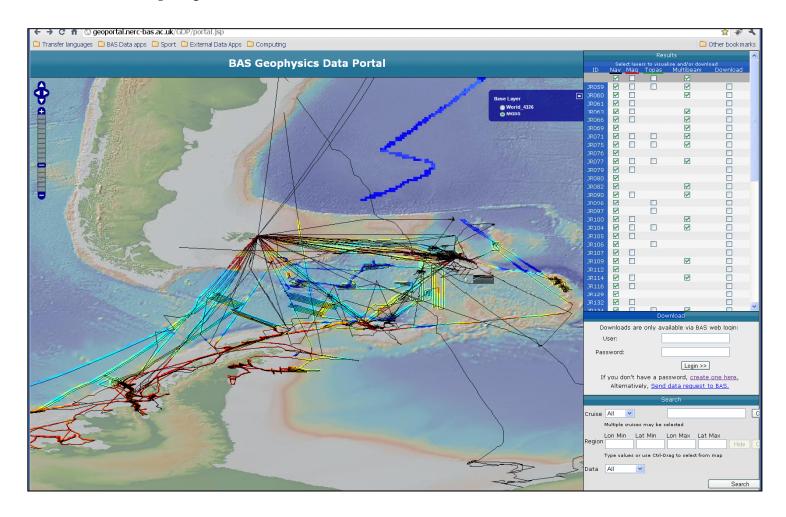
Data Management

- Stored on BAS storage area network under survey name
- Most surveys have raw, processed, clean xyz and quick view grid data
- Data processed using Kongsberg Neptune (2000 2006) and MB-System (>2006)
- Multibeam navigation (and metadata) stored in a spatial database accessed by.....






BAS Geophysical Data Portal



http://geoportal.nerc-bas.ac.uk/GDP/



Future Upgrades

- James Clark Ross Upgrade to Kongsberg EM122 multibeam
- Underway CTD system
- Geophysical data manager post





