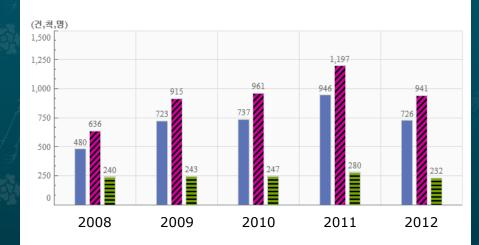
Rock and Reef Survey and Service with Airborne Lidar

Eunmi Chang, Hyo-Hyun Sung, Jaeyeong Roh, Eunyoung Kim

Ziinconsulting INC., Ewha Woman's University Korean Hydrographic and Oceanographic Administration Geostrory INC.

1. Backgrounds

Based on (IMO Res. A 884(21))



Number of accidents Number of ships Number of death

Recent 5 years showed the increase in number of all the marine accident including fishing boat and non fishing vessel. Main causes are engine malfunction, collision, being stuck on a rocks, fire, explosion, and sinking.

Marine accidents has increased

Rias form coast (headland-bay-lots of islands) Nautical Charts have been distributed to large ships but small leisure ships do not have such information





1. Background -Accident at Tidal Flat





Police widen probe into boot camp deaths

Published : 2013-07-21 19:48 / Updated : 2013-07-22 09:35

The deaths of five students at a private seaside boot camp Thursday have ignited debate over lax safety and flawed operations of military-style boot camps for young people. Police were widening their probe into the accident in Taean, South Chungcheong Province, in which the high-school students drowned after they followed trainers' orders to take off their life jackets and go into the sea. Two instructors, who were leading a group of 80 students on the second day, ordered them to enter the sea without life jackets.

Minutes after entering the water at around 5:10 p.m., 23 students were swept up by a strong current and five went missing.

"The camp instructors called the coast guard at around 5:34 p.m., 24 minutes after the accident, during which they were looking for

the kic Regio

in, head of the West

n (monicasuk@heraldcorp.com)


1. Backgrounds

Systematic Survey Required

- Real Time Kinematic-GPS survey costs much.
 Less detailed information over larger areas.
- The shape of rocks are not known
- It is necessary to keep large scale survey for the rocks and reefs.

Undersea feature in shallow water

- Important for the navigation
- Individual experience cost or Societal cost?
- Increase in leisure activities




1. Backgrounds

Rocks shows always or Rocks in case of lower sea level

The shape of rocks from the sea surface

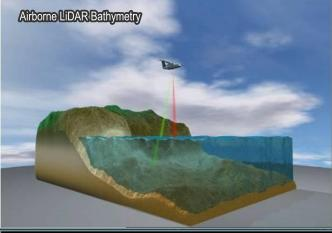


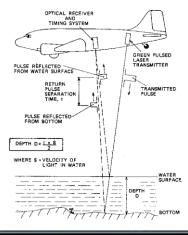
Rocks with the continuous depth data which show the undersea part of geomorphic features

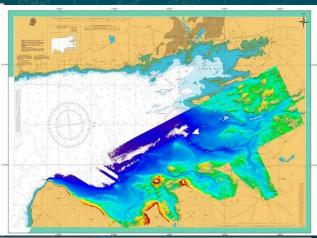


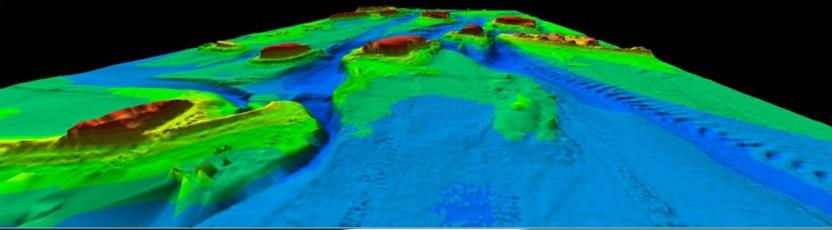
2. Review cases: CZMIL

Laser Mapping cases

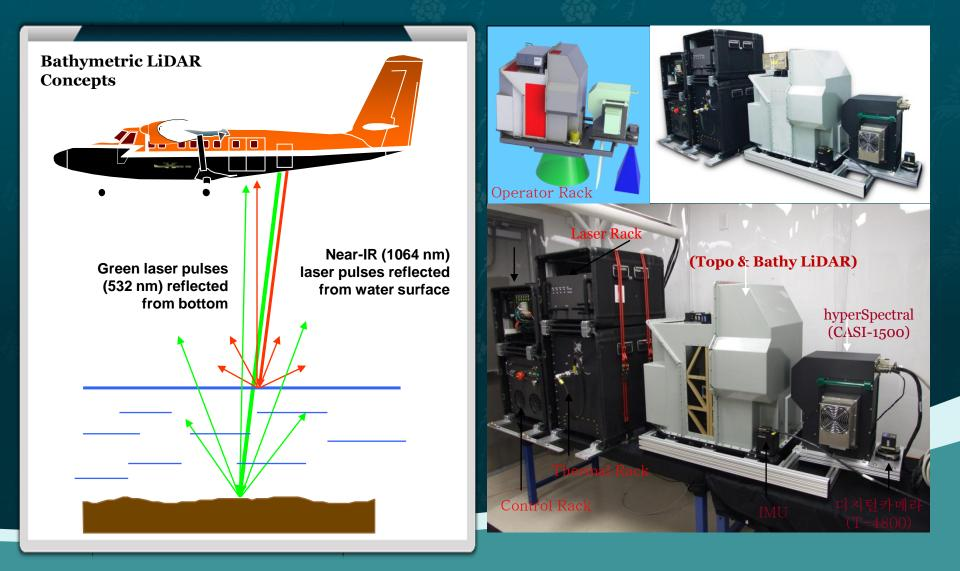








2. Review cases: CZMIL




2. Review cases: CZMIL

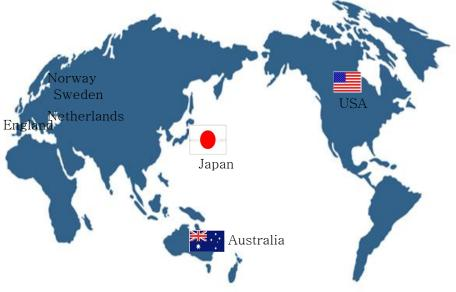
[history of development]





- 2003 SHOALS 1000 SHOALS 1000T
- ²⁰⁰⁵ SHOALS 3000TH(CHARTS)
- 2006 CZMIL development starts (JALBTCX)
- 2010 SHOALS 3000
- 2012 CZMIL product (4)








2. Review cases: CZMIR

CZMIL HydroFusion Product	Processing Level
Lidar points cloud	Level 2
Lidar depth grid Lidar topo/bathy DEM, 1 m Lidar topo/bathy bare earth DEM, 1 m LIDAR and Hyperspectral surface reflectance image mosaic LIDAR and Hyperspectral bottom reflectance image mosaic LIDAR and Hyperspectral water attenuation images Hyperspectral bottom fraction images Hyperspectral water quality image mosaics(Chl, SSC,CDOM) RGB Ortho image mosaic, 0.2 m	Level 4
Benthic habitat classification map Land cover classification map	Level 5
NAVD88 shoreline vector USGS Dune height elevations Building foot print vector	Level 6

2.US. Army Corps Eng. Test

Digital Camera Image

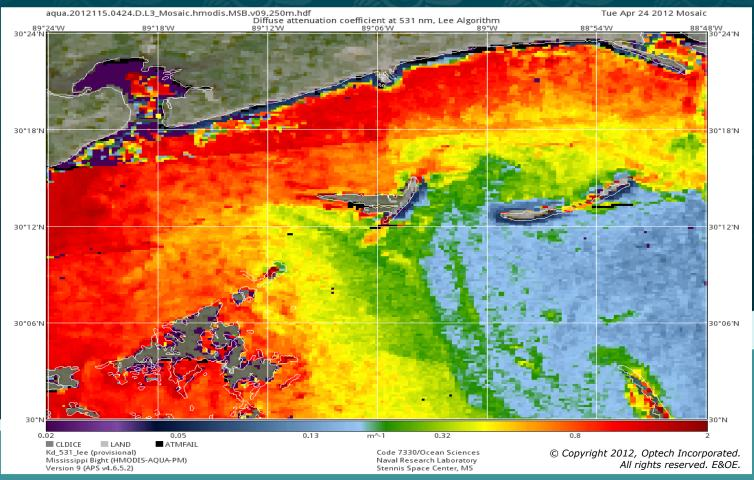
◆ 20cm resolution Digital Camera Image Cat Island April 25. 2012



2. US. Army Corps Eng. Test

Cat Island April 24, 2012 MODIS Aqua

Kd_531 (250m Resolution)



2.Their Results

Preliminary Results

- Short system response time allow to detect power lines.
- 10,000 Hz for deep water and 70,000Hz for Shallow/Topo provide high spatial resolution image products.
- CZMIL detectable depth is about 2.5 time of secchi depth.
- High performance in shallow or turbid water
- Maximum Depth
 - Mississippi Data Collection
 - \rightarrow 7.1m at approximately 0.4 Kd @532nm (MODIS data)
 - Florida Data Collection
 - \rightarrow 40 m at approximately 0.12 Kd @532nm (MODIS data)

© Copyright 2012, Optech Incorporated. All rights reserved. E&OE.

2.Lessons from the test:

♦ ALB Wish List

Cost reduction

- Smaller team (Max. 4 people in the field)
- Reduce processing time
- Lighter system to fit smaller planes
- Improved performance
 - Non fixed altitude system
 - Dedicated topo mode
 - Very shallow water and high density
 - Seafloor reflectance
 - Less sensitive to environmental condition
 - Universal software

CZMIL 2/3 cost cut

© Copyright 2012, Optech Incorporated. All rights reserved. E&OE.

2. Purpose of Study

Using Bathymetric Lidar technologies Scientific Reef ad Rock Survey and Data Management



Individual Rock Survey

limitations of existing technologies

22

- single beam, and multi beam data
- Virtual Reference System-RTK output
- Design for the survey outputs and test

Reef and rocks DB setting

JJ

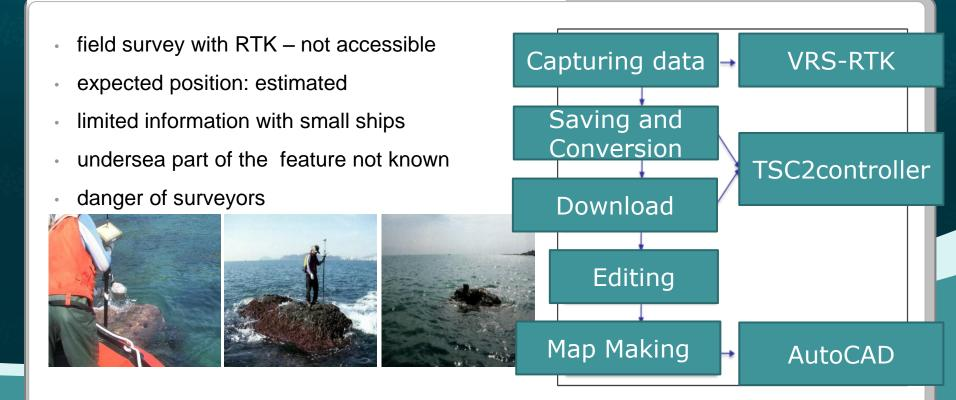
- Database design for current status of reefs
- Reef Shape classification and application suggestion
- Information communication and

propagation

3. Methods: Reef Survey

(1) AS-IS analysis


Survey by ship



3. Methods :Reef Survey

(1) data sheet

nun	ıber	CS-N-82	
011	coordinate	-	
Old data	(WGS84)	-	No.
uata	Depth (DL)	_	11.14
		36-24-18.74	
	coordinate	Ν	
New data	(WGS84)	129-25-31.64	
uala		Е	
	Depth (DL)	-0.3m	
cla	Always-	Contra Co	
CIE	Occasional		
Average surface height 0.131cm		0.131cm	
AH	IHL	0.262cm	10.4
			and the second



* 2011 survey report



site location and depth data

subjective & experience-dependent


Undersea

Part features

- time-consuming
- spot survey possible
- undersea part of rocks are not know

3. Methods: new approach

(2) Report from the survey results



3. Methods: mapping two ways

(3) Old Data collections

- collecting old data from data sheet
- reports, vector data, pictures
- classify the data to old and new
- high level height determination

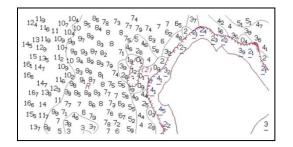
	No,	2-1	관측고 : -1.	결정고 : -2.0		
		구성과	-		구성과	-
	GS-84	- 0 - 1	-	UTM	104	-
1 440	G3-04	신성과	35-49-09,86 N	OTM	신성과	3967070,13
			126-23-12,81 E			263925,04
천	소수심	구성과	-	비고		간춬
	(m)	신성과	-2.0	비표		신물

6									<u> </u>		
	-		\smile		조위관측.	소 : 신지	No. 17	ВМ			
	계성	산자: 지호근	검산자: 최승우	_	평균해면 3,395m				약최고고조면		6,790m
	순번		위 치		신 성 과				구성과		ย่าว
	군민	신성과	구성과	관측 일시	관측고 (m)	조위 (m)	결정고 (m)	노,간출 구분	높이 (m)	노간출 구분	미포
,	5-7	35-48-26,10 126-25-21,85			-8,1		4,7	노출	-	-	
	5-8	35-48-35,05 126-25-40,88			-6,99		3,6	노출	3,3	노충	
	5-9	35-48-43,09 126-25-42,00			-9,63		6,2	노출	6,1	노출	
	5-10	35-48-44,94 126-25-46,19			-10,18		6,8	노출	7	노출	
	5-11	35-48-48,01 126-25-46,26		9/17	-5,01		-5,1	간출	-	-	
	5-12	35-48-48,59 126-25-42,74			-4,31		-4,4	간출	-	-	
	5-13	35-48-54,92 126-25-37,11			-6,53		-6,6	간출	-	-	
	6-1	35-48-17,22 126-24-27,80			-2,66		-2,7	간출	-	-	
	6-2	35-47-34,86 126-25-05,01			-1.7		-1,7	간출	-2,2	간출	
	6-3	35-47-43,16 126-25-25,81			-8,24		4,8	노출	-	-	
	6-4	35-47-34,80 126-25-29,40			-6,91		3,5	노출	4,9	노출	
	7-1	35-47-49,98 126-25-47,74		10/26	-7,23		3,8	노출	-	-	
	7-2	35-48-03,38 126-26-13,76			-5,66		-5,7	간출	-	-	
	7-3	35-48-00,10 126-26-18,0			-2,96		-3,0	간출	-	-	
	7-4	35-47-59,78 126-26-21,88			-5,11		-5,2	간출	-5,6	간출	
	7-5	35-47-55,04 126-26-38,87			-2,63		-2,7	간출	-1,7	간출	
	7-6	35-47-55,22 126-26-42,3			-14.19		11	노출	13	노출	
	7-7	35-47-57,45 126-26-48,80			-10,53		7,1	노출	8,5	노출	

3. Method: Database Design

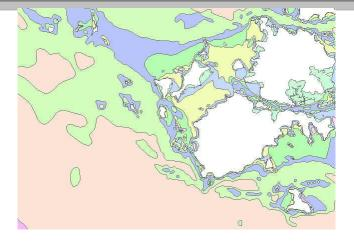
(4) DB design for the management

- link land class for old and new data
- configuration DB management







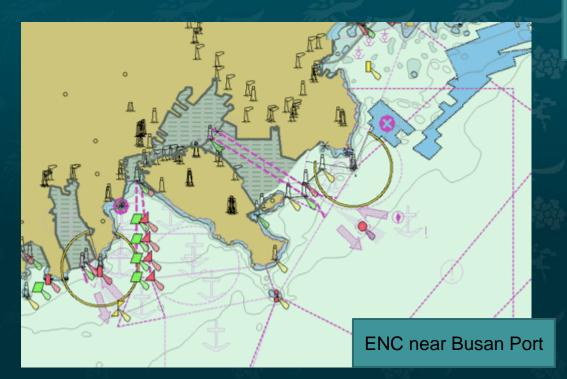


FID	Shape	OBJ_CD	SGG_CD	SURV_KD	ISLD_NM	SURV_	OBJ_LENGTH	LI_KIND
8254	Polyline	LA	46770	측량	외나로도	2008	37,2089	육지부
8255	Polyline	LA	46770	측량	외나로도	2008	156,547	육지부
8256	Polyline	LA	46770	측량	외나로도	2008	64,4198	육지부
8257	Polyline	LA	46770	측량	외나로도	2008	120,381	육지부
8258	Polyline	LA	46770	측량	외나로도	2008	303,263	육지부
8259	Polyline	LA	46770	측량	외나로도	2008	42,210201	육지부
8260	Polyline	LA	46770	측량	외나로도	2008	174,619	육지부
8261	Polyline	LA	46770	측량	외나로도	2008	62,429001	육지부
8262	Polyline	LA	46770	측량	외나로도	2008	337,004	육지부
8263	Polyline	LA	46770	측량	외나로도	2008	66,308601	육지부
8264	Polyline	LA	46770	측량	외나로도	2008	267,30701	육지부
8265	Polyline	LA	46770	측량	외나로도	2008	462,646	육지부
8266	Polyline	LA	46770	측량	외나로도	2008	255,506	육지부
8267	Polyline	LA	46770	측량	외나로도	2008	126,138	육지부
8268	Polyline	LA	46770	측량	외나로도	2008	35,665501	육지부
8269	Polyline	LA	46770	측량	외나로도	2008	719,94	육지부
8270	Polyline	LA	46770	측량	외나로도	2008	70,020302	육지부

4. Expected Results

- set of point clouds (screened raw data)
- comparison sheet between old data and new data
- limitations of each method for the survey of rocks and reefs
- database design and data propagation strategies: accepting Gov 3.0 policy

1. updating nautical chart



Nautical chart

e-Navigation

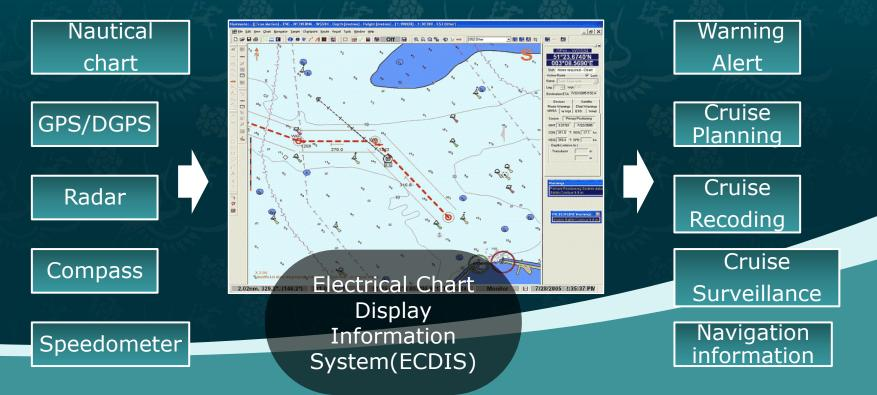
Application System Development -ECDIS -ENC distribution

1. updating nautical chart

Application System Development

- ECDIS

- ENC distribution



2. providing basic data for coastal area management



2.providing basic data for coastal area management



Surface navigation and Lighthouse information system

Major Lighthouses in the Country





Conclusions

We explained why Korean Government has tried to adopting emerging technologies: ultimate goal for the safety in the area :Tidal flat and rock and reef near shore

Old survey results are also archived with matching table with new results Database design and Application development plan will enhance the usage of the scientific results of Coastal Zone Mapping and Imaging Laser.

♦ Thank you for listening

Further information: <u>emchang21@gmail.com</u>
www.ziinconsulting.com