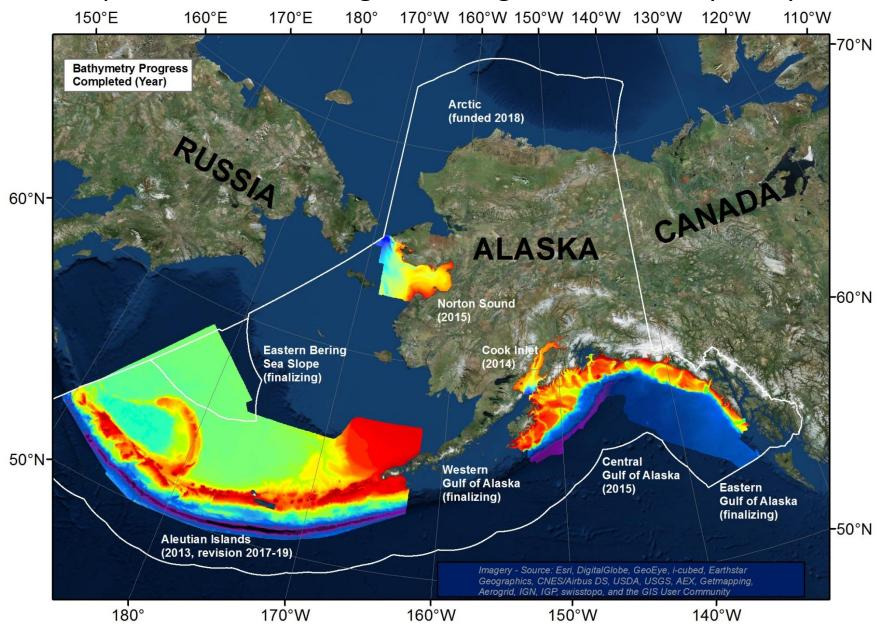
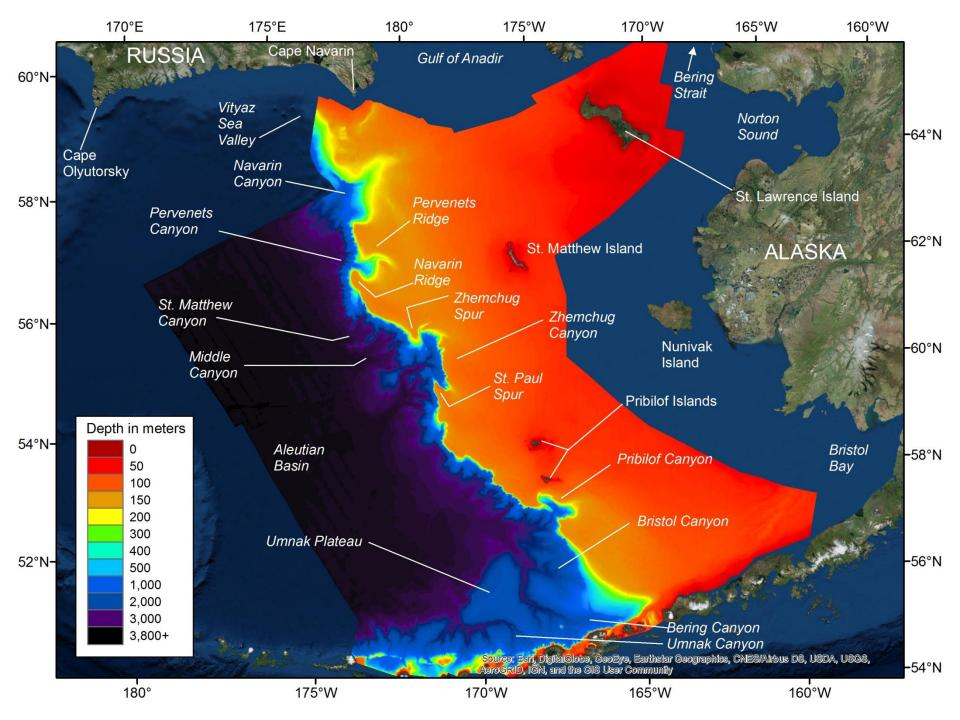


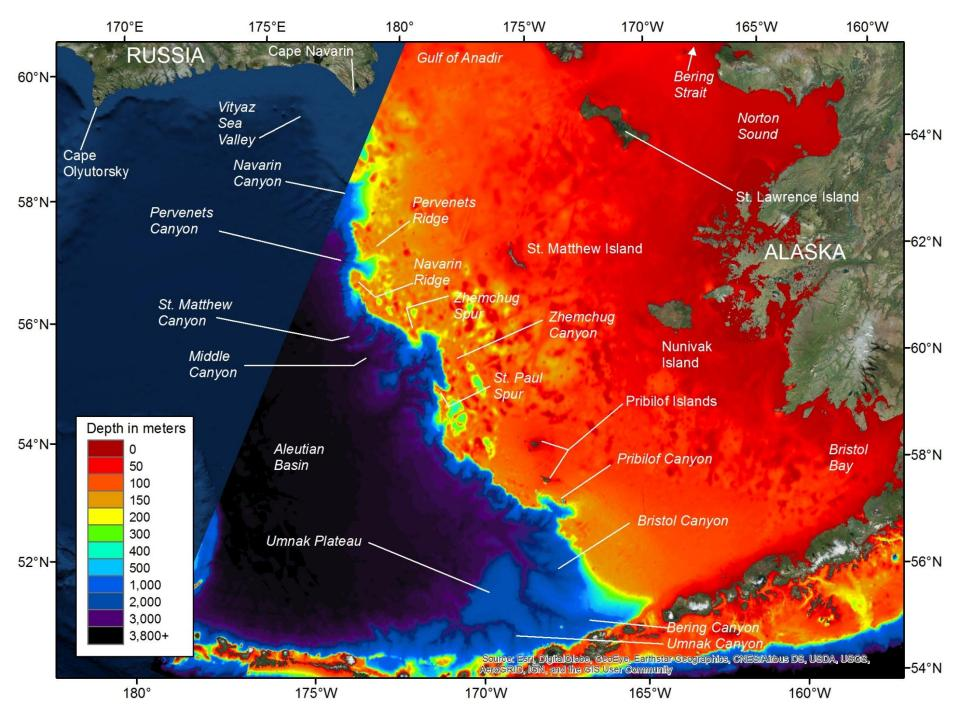
Megan Prescott – GIS Technician

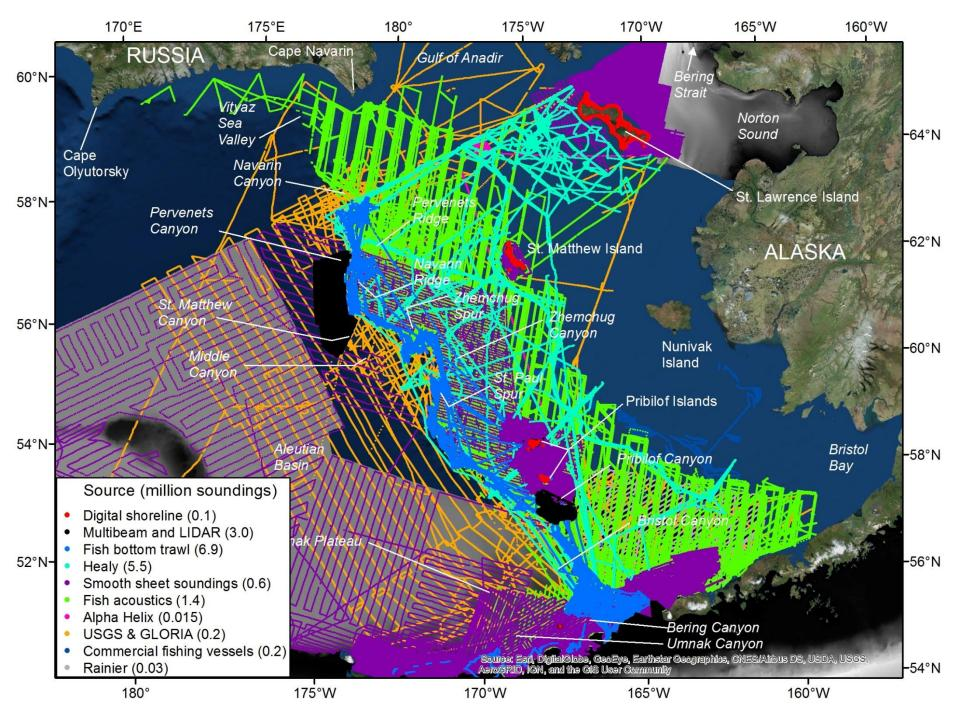
NATIONAL MARINE FISHERIES SERVICE

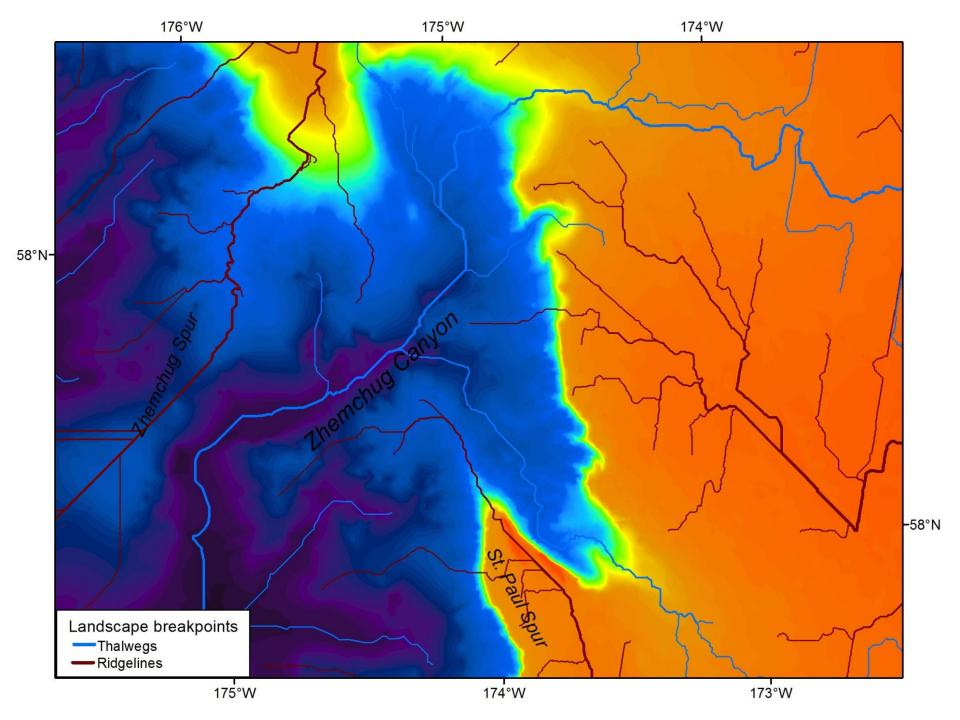
http://www.afsc.noaa.gov/RACE/groundfish/bathymetry/

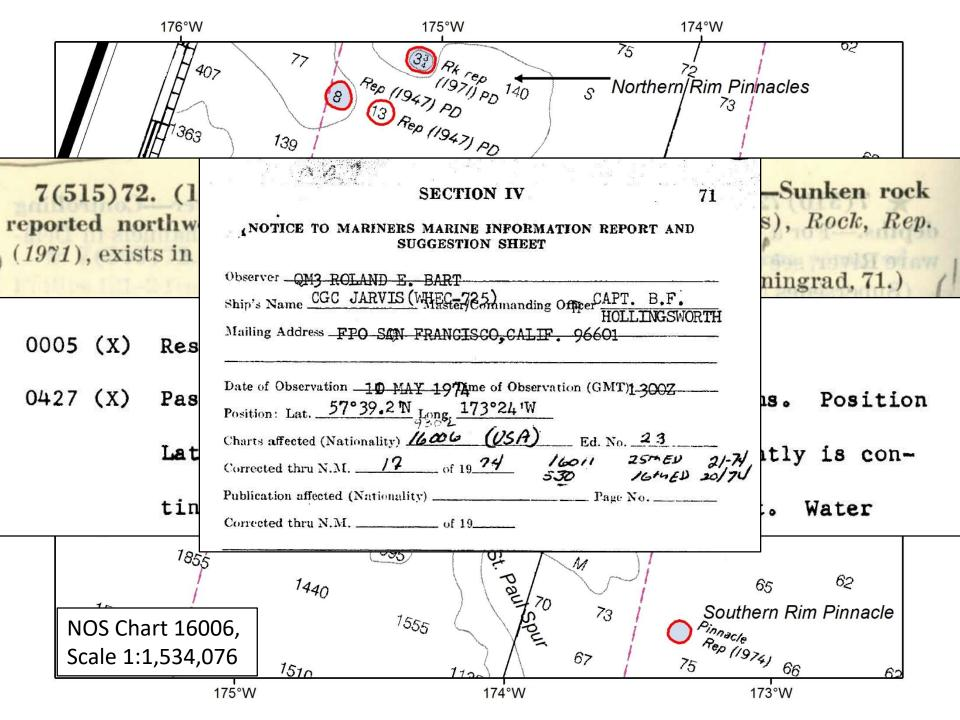


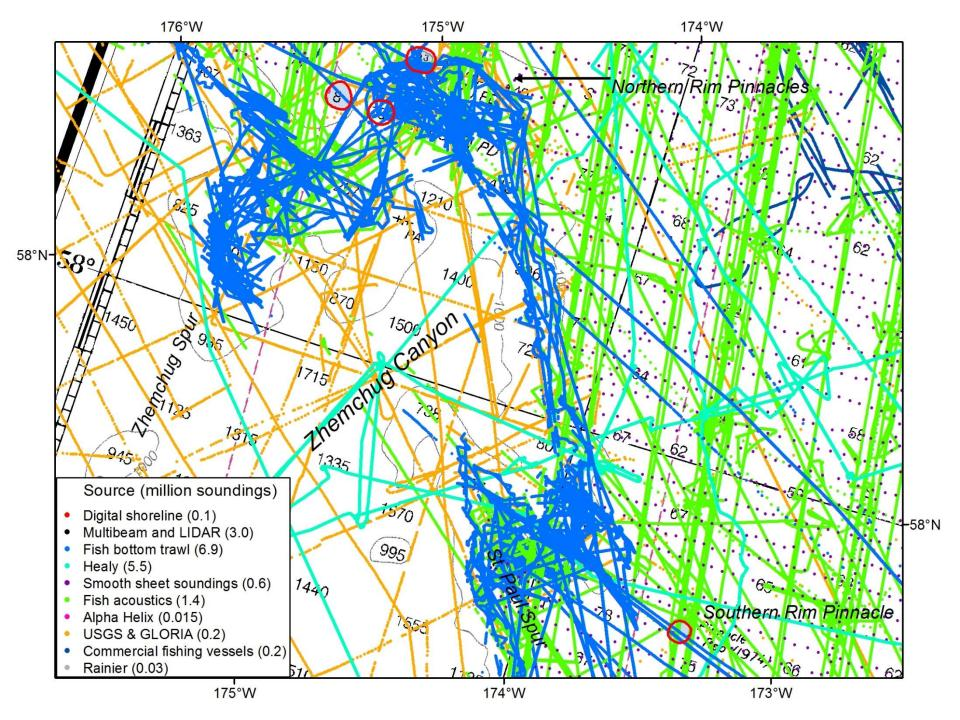






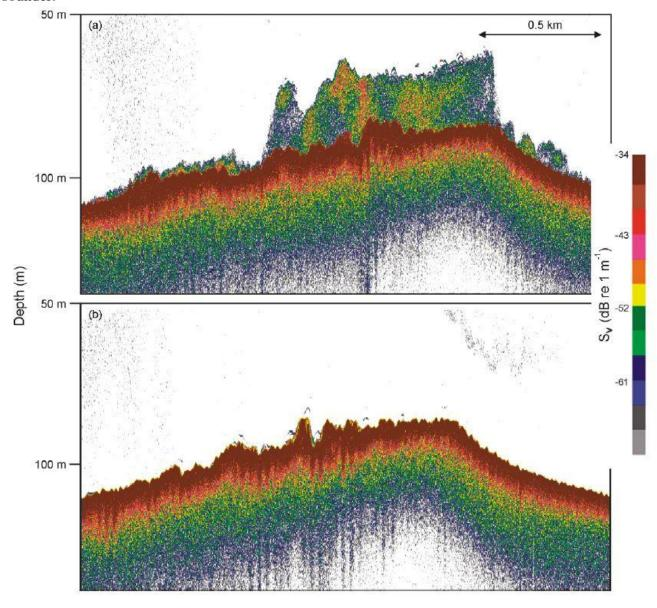


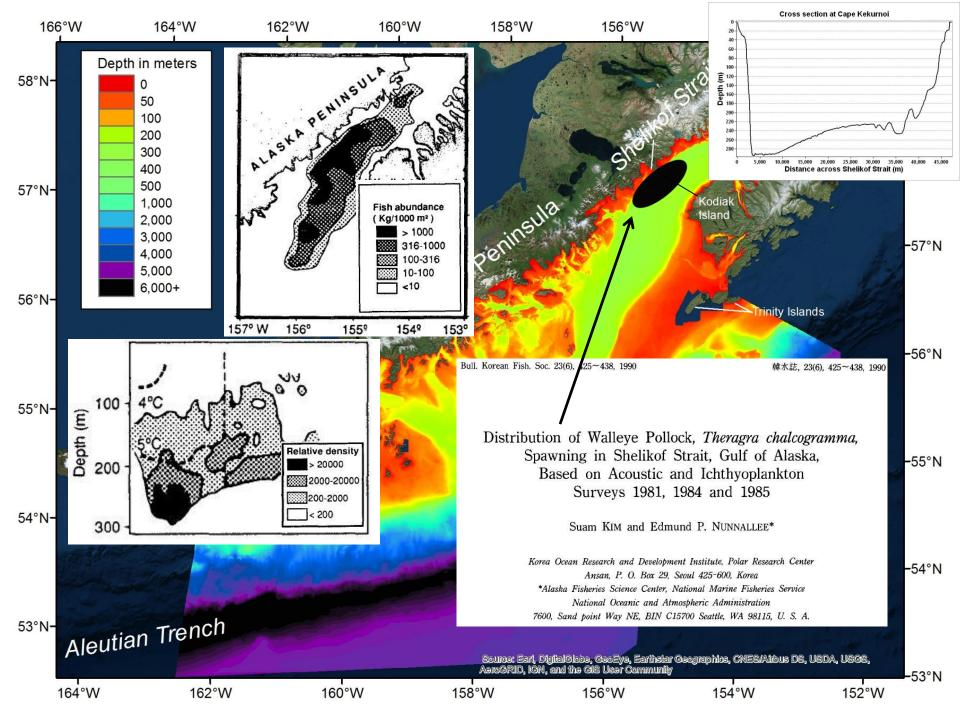




Rooper et al. 1667

Fig. 8. Acoustic volume backscatter strength (S_v , dB re 1 m⁻¹)) from transects over the Zhemchug ridges showing (a) daytime and (b) nighttime volume backscatter in the water column from 40 m below surface to the seafloor. Data were collected using a calibrated 38 kHz Simrad ES-60 echosounder.



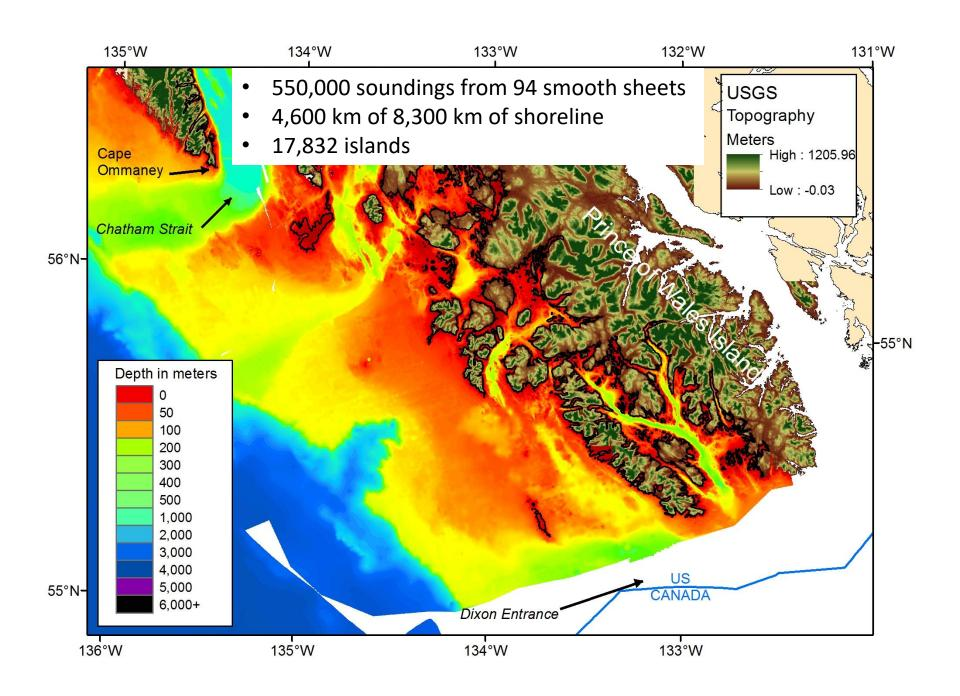


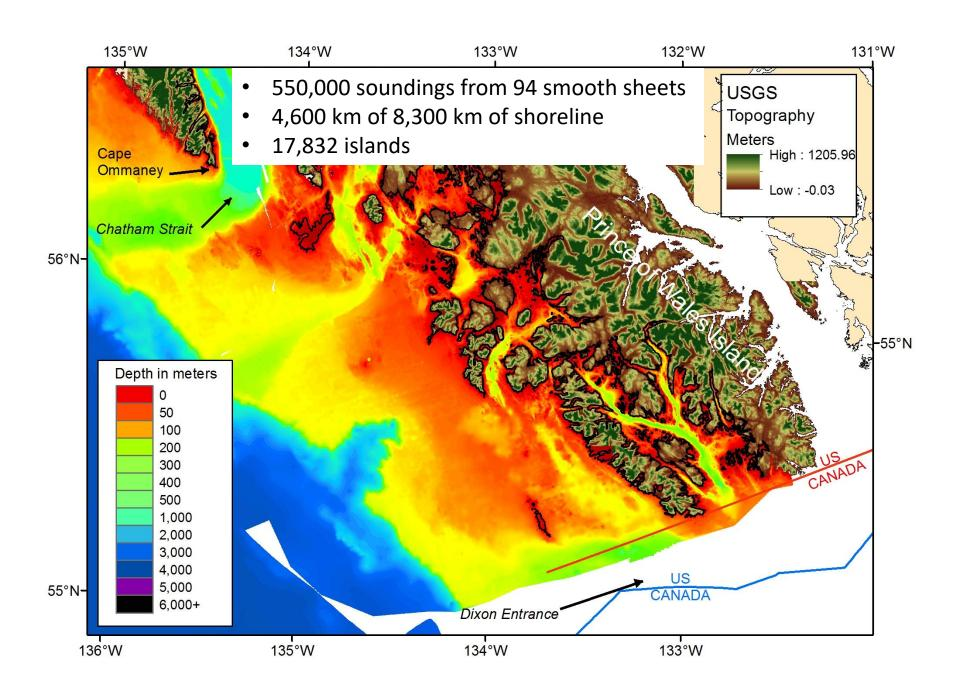




Alaska

pollock,

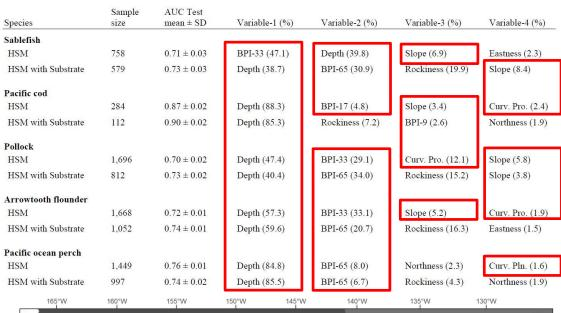


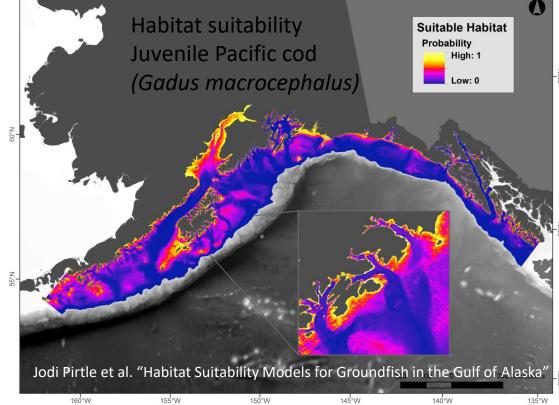


Juvenile groundfish habitat modeling





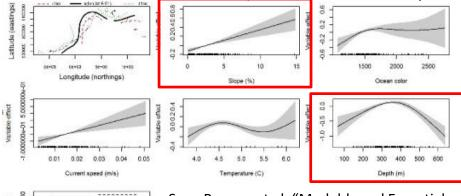




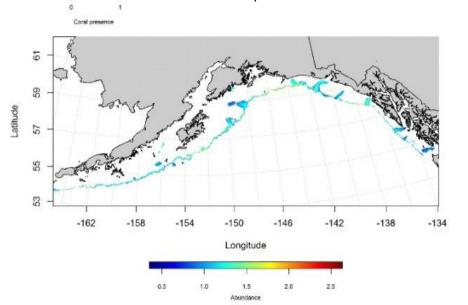


ESSENTIAL

FISH HABITAT
Shortraker rockfish (Sebastes borealis)



Sean Rooney et al. "Model-based Essential Fish Habitat Definitions for Gulf of Alaska **Groundfish Species**





http://www.afsc.noaa.gov/RACE/groundfish/bathymetry/

Future work

- Publish EBS, wGOA and eGOA bathymetry
- Revise Aleutian Islands (2017-2019)
- Arctic IBCAO (2018)
- Data gaps map for Alaska
- Acquire more commercial fisher data